
Contents lists available at ScienceDirect

Geomorphology



journal homepage: www.elsevier.com/locate/geomorph

Review

Enhanced sediment delivery in a changing climate in semi-arid mountain basins: Implications for water resource management and aquatic habitat in the northern Rocky Mountains

Jaime R. Goode *, Charles H. Luce, John M. Buffington

U.S. Forest Service, Rocky Mountain Research Station, 322 E. Front St., Suite 401, Boise, ID 83702, USA

ARTICLE INFO

Article history: Received 14 September 2010 Received in revised form 6 June 2011 Accepted 19 June 2011 Available online 14 July 2011

Keywords: Sediment yield Climate change Wildfire Forest roads Aquatic habitat Idaho batholith

ABSTRACT

The delivery and transport of sediment through mountain rivers affects aquatic habitat and water resource infrastructure. While climate change is widely expected to produce significant changes in hydrology and stream temperature, the effects of climate change on sediment yield have received less attention. In the northern Rocky Mountains, we expect climate change to increase sediment yield primarily through changes in temperature and hydrology that promote vegetation disturbances (i.e., wildfire, insect/pathogen outbreak, drought-related die off). Here, we synthesize existing data from central Idaho to explore (1) how sediment yields are likely to respond to climate change in semi-arid basins influenced by wildfire, (2) the potential consequences for aquatic habitat and water resource infrastructure, and (3) prospects for mitigating sediment yields in forest basins. Recent climate-driven increases in the severity and extent of wildfire suggest that basin-scale sediment yields within the next few years to decades could be greater than the long-term average rate of 146 T km⁻² year⁻¹ observed for central Idaho. These elevated sediment yields will likely impact downstream reservoirs, which were designed under conditions of historically lower sediment yield. Episodic erosional events (massive debris flows) that dominate post-fire sediment yields are impractical to mitigate, leaving road restoration as the most viable management opportunity for offsetting climate-related increases in sediment yield. However, short-term sediment yields from experimental basins with roads are three orders of magnitude smaller than those from individual fire-related events (on the order of $10^{1} \, \text{T km}^{-2} \, \text{year}^{-1}$ compared to 10⁴ T km⁻² year⁻¹, respectively, for similar contributing areas), suggesting that road restoration would provide a relatively minor reduction in sediment loads at the basin-scale. Nevertheless, the ecologically damaging effects of fine sediment (material <6 mm) chronically produced from roads will require continued management efforts.

© 2011 Published by Elsevier B.V.

1. Introduction

The delivery and transport of sediment through mountain rivers is important to both aquatic ecology and water resource management (Salo and Cundy, 1987; Rice et al., 2001; Dunbar et al., 2010). For fishes and other aquatic biota, the volume and caliber of sediment supplied to a river affect channel morphology, the relative stability of substrate, and the spatial distribution of habitat patches (Cummins and Lauff, 1969; Salo and Cundy, 1987; Montgomery et al., 1996; 1999; Madej and Ozaki, 2009; May et al., 2009). For water resource managers, sediment supply and transport affect water quality, the operational life-span of reservoirs, and the potential for flooding when channels aggrade. While the effects of climate change on water resources have been extensively considered in recent decades (IPCC, 2007), studies examining the physical response of rivers have generally focused on potential changes in hydrology (Dettinger and Cavan, 1995: Barnett et al., 2008: Hamlet and Lettenmaier, 1999: Rajagopalan et al., 2009; Stewart et al., 2004; Milly et al., 2008) and stream temperature (Peterson and Kitchell, 2001; Webb et al., 2008; Isaak et al., 2010), with relatively less investigation of the effects of climate change on sediment yields. Those studies that have been done tend to focus on changes in fluvial transport resulting from climatedriven changes in runoff (e.g., Coulthard and Macklin, 2001; Coulthard et al., 2005; 2008; Boyer et al., 2010; Verhaar et al., 2010), with few studies examining changes in hillslope sediment production to river networks (but see Goudie, 2006; Lane et al., 2008). In mountain basins, we expect climate change to alter sediment yields primarily through changes in temperature and hydrology that promote vegetation disturbances (e.g., wildfire, insect/pathogen outbreak, drought-related die off), which effectively reduce hillslope stability and alter the styles and rates of geomorphic processes that cause erosion (e.g., Bull, 1991).

A growing volume of literature describes recent changes to hydrology in the western US in terms of shifted runoff timing (Cayan



^{*} Corresponding author. Tel.:+1 208 373 4381; fax: +1 208 373 4391. *E-mail address*: jaimeg@uidaho.edu (J.R. Goode).

⁰¹⁶⁹⁻⁵⁵⁵X/\$ – see front matter $\textcircled{\sc 0}$ 2011 Published by Elsevier B.V. doi:10.1016/j.geomorph.2011.06.021

et al., 2001; Barnett et al., 2008; Regonda et al., 2005; Stewart, 2009), driven by warming temperatures which have increased rain/snow fractions and increased melt rates (Mote et al., 2005; Knowles et al., 2006). Others have noted declining trends in precipitation and streamflow (Service, 2004; Luce and Holden, 2009; Clark, 2010) or some expectation of future declines (Barnett and Pierce, 2009; Rajagopalan et al., 2009). Such warming and drying trends have also been associated with increased wildfire occurrence and severity (Westerling et al., 2006; Holden et al., 2007; Littell et al., 2009). Although wildfires are well known catalysts for erosion and increased sediment yield in small basins (Meyer et al., 2001; Miller et al., 2003; Istanbulluoglu et al., 2003; Shakesby and Doerr, 2006; Cannon and DeGraff, 2008; Cannon et al., 2010), the potential contribution of climate-driven increases in wildfire activity to the sediment production in large river basins has not been well quantified. Furthermore, little has been documented about the consequences of such changes to aquatic ecosystems or human infrastructure, except at local scales (Benda et al., 2003; Bisson et al., 2003; Lyon and O'Connor, 2008; Arkle et al., 2010), leaving many open questions about the potential to adapt water resource and aquatic habitat management strategies to anticipated climate changes.

Despite a relatively limited contemporary literature on climate change and sediment yields in the western US, a combination of mechanistic process studies and paleoenvironmental studies support an understanding that sediment yields in the region could generally increase in a warming and drought-prone environment through effects on vegetation and hydrology (Meyer et al., 1995; Pierce et al., 2004; Istanbulluoglu and Bras, 2006; Collins and Bras, 2008; Whitlock et al., 2008). In light of this general understanding, critical questions concern (1) the expected magnitude of climate-driven changes in sediment yields, at least in a relative sense; (2) the potential consequences for aquatic habitat and water resource infrastructure; and (3) the prospect of ameliorating these changes in sediment yields.

Sediment can be beneficial or detrimental to fish and aquatic macroinvertebrates by either providing or polluting habitat (Dunham et al., 2003; Lyon and O'Connor, 2008; Arkle et al., 2010). This outcome depends on the timing of delivery, the volume, and the caliber of the sediment, which are contingent on the basin-specific processes and sources that generate sediment. Understanding how processes and rates of sediment delivery might be altered by climate change can give insight about potential stresses on aquatic ecosystems and water resource infrastructure. Furthermore, comparing inputs from natural processes that may be altered in a changing climate to those from land management activities can be used to determine the extent to which detrimental sediment yields can be altered through remediation and watershed restoration.

To explore how changes in the sediment regime might affect aquatic habitat and water resource infrastructure, we examine the natural processes of sediment generation and delivery and consider how these processes will be altered in a changing climate. Because the processes controlling sediment yield ultimately depend on the local context (site-specific climate, geology, topography, vegetation, soils, and land use), we explore the above questions in terms of a case study for central Idaho. This region provides a setting where a number of ecologic and management issues interface, including threatened and endangered salmonids, water supply, and wildfire. Historic sources of sediment also include mining, livestock grazing and logging, but these land uses have been substantially reduced in the study area compared to historic levels (Hessburg and Agee, 2003). Over the last 5 decades, contention over forest management in this region (Megahan et al., 1980) has lead to numerous watershedbased studies of sediment generated from roads and burned areas that we draw upon here (e.g., Megahan and Molitor, 1975; Seyedbagheri et al., 1987; Megahan et al., 2001). To provide context for this discussion, we first review the effects of climate on vegetation, hydrology, and geomorphic processes in semi-arid mountain basins influenced by wildfire.

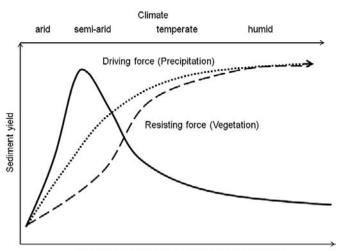
2. Effects of climate on sediment yield

It is well established that climate exerts a strong external control on landscapes; more importantly, changes in climate promote disturbances and threshold crossing, which ultimately produce some geomorphic response (e.g., Bull, 1991). Sediment yields tend to be larger in semi-arid climates than in arid and humid environments due to the regulating effect of vegetation on hillslope stability and soil generation (Langbein and Schumm, 1958; Kirkby and Cox, 1995; Istanbulluoglu and Bras, 2006; Collins and Bras, 2008). Such trends can be conceptualized through the role of climate in moderating the relationship between driving forces (precipitation, weathering/soil formation) and resisting (vegetation type and density) forces (Fig. 1). In semi-arid landscapes, the amount of precipitation is sufficient to generate soils and drive erosion, but limits the amount of vegetation growth needed to stabilize hillslopes from erosion. Controlling for the effects of rock type and slope, the climaterelated driving forces outweigh the resisting forces in these systems. Because these systems are highly prone to wildfire and other vegetation disturbances, the relationship between driving and resisting forces on hillslopes is further modified by periodic reductions in vegetation cover and root strength, thereby influencing sediment yields. The size of the vegetation disturbance, as well as the sensitivity of the landscape to changes in vegetation cover, are both factors that govern the change in sediment yield following disturbance (Collins and Bras, 2008), further emphasizing the importance of local context.

The effects of climate change on sediment yield have been demonstrated over different time scales (e.g., Bull, 1991; Knox, 1993; Molnar, 2001; Zhang et al., 2001; Pierce et al., 2004), however contemporary changes in sediment regime may be difficult to detect through conventional measurements of fluvial transport. This is due, in part, to the disparity in temporal resolution between suspended sediment data and stream flow data, which makes detection of transient peaks in sediment concentration without accompanying peaks in flow improbable. For example, weekly or monthly sediment transport samples are not likely to capture a pulse of sediment from a brief thunderstorm over a burned area, and if seen, such an observation would appear as an anomaly compared to the rest of the data, adding apparent uncertainty to the rating curve used to calculate sediment yields. Although methods to continuously sample suspended load are improving, historical data without such measurements may be difficult to compare. Similarly, bedload transport data may be insufficient to detect climatic changes in sediment yield because of low sampling frequency and a paucity of high-flow measurements (e.g., Barry et al., 2008). Furthermore, the inherent temporal variability of sediment transport (e.g., Wilcock, 1992; Ryan and Dixon, 2008), especially in supply-limited systems, makes it difficult to statistically test a shift in these rates. Lacking quantitative measurements of recent climate-forced shifts in sediment yield, we synthesize the available literature to develop a process-based understanding of potential response to climate change in semi-arid basins influenced by wildfire.

2.1. Post-fire erosion and sediment delivery

Wildfires are one of the most important vegetation-altering natural disturbances in western North America, with direct effects on sediment yield (Swanson, 1981; Moody and Martin, 2009). Wildfires promote hillslope instability (landslides and debris flows) and large-scale erosion (rills and gullies) via two dominant mechanisms: removal of vegetation and creation of water-repellent soils (Megahan and Molitor, 1975; DeBano, 2000; Istanbulluoglu et al., 2002; Shakesby and Doerr, 2006).



Vegetation density (areal coverage and root mass)

Fig. 1. Conceptual plot of sediment yield (solid line) relative to hydroclimate and the regulating role of vegetation. Sediment yield curve is based on the empirical relationship developed by Langbein and Schumm (1958). The dashed lines indicate the relative increase in resistance to erosion that vegetation provides as the driving force of precipitation increases. The greatest divergence in the lines occurs in semi-arid climates, where there is sufficient precipitation to drive erosion, but a limited amount of frequently disturbed vegetation to stabilize hillslopes from erosion. The result is greater sediment yield in semi-arid climates.

Removal of vegetation lowers erosion thresholds and increases runoff rates. The combined result of these altered processes is commonly a translation of massive amounts of sediment from hillslopes to fluvial systems in episodic pulses, such as landslides and debris flows (Klock and Helvey, 1976; Hooke, 2000; Miller et al., 2003; Cannon and DeGraff, 2008; Moody et al., 2008). Accelerated rates of dry ravel (Roering and Gerber, 2005; Jackson and Roering, 2009) may also be responsible for supplying hollows and low-order channels with additional sediment for transport to the fluvial network via landslides and debris flows (Wells, 1987).

Because wildfire and storm characteristics are important controls on sediment delivery, climate-driven variation in both wildfire and hydroclimate are likely to produce changes in sediment yields. Depending on the local hydroclimatic regime, different types of storms can trigger erosional events: moderately intense frontal systems (Florsheim et al., 1991), high-intensity convective storms (Meyer et al., 1995; Meyer and Wells, 1997; Moody et al., 2008; Cannon et al., 2008; 2010), and winter rain-on-snow events (Meyer et al., 2001; Miller et al., 2003). In these different settings, post-fire debris flows initiate by two primary processes (1) runoff-driven flow concentration and progressive sediment "bulking", causing downstream transitions in rheology from clear-water flow to hyperconcentrated flow, and ultimately the development of a proper debris flow (Meyer et al., 1995; Cannon et al., 2003; 2010; Welcker, 2011); and (2) saturationinitiated failure of discrete landslides (Megahan et al., 1978; Meyer et al., 2001; Cannon and Gartner, 2005). In severe fires, post-fire reduction in root cohesion contributes to the later of these two processes (e.g., Swanston, 1971; Burroughs and Thomas, 1977; Schmidt et al., 2001; Jackson and Roering, 2009).

2.2. Climate controls on wildfire

Understanding climate and wildfire variability at different time scales provides an important context for future expectations (Pierce and Meyer, 2008). Wildfire occurrence, frequency, size, and regional synchrony have been shown to correlate with climate variability over different timescales (Swetnam and Betancourt, 1998; Briffa, 2000; Whitlock et al., 2003; Pierce et al., 2004; Marlon et al., 2006; Kitzberger et al., 2007; Trouet et al., 2010). Paleoclimate studies document millennial-scale climate variability as a dominant factor affecting the history of large wildfires in the western US throughout the Holocene (Whitlock et al., 2003; Pierce et al., 2004). The stratigraphy and charcoal preserved in fire-related alluvial fan deposits show a correspondence between fire severity and Holocene climate variability, further linking climate and wildfire as drivers of sediment delivery (Meyer et al., 1995; Meyer and Pierce, 2003; Pierce et al., 2004).

Over long time scales (> 10^3 year), changes in forest composition complicate the relationship between climate change and wildfire characteristics (size, severity, and frequency). Through its influence on vegetation type, growth rates, and density, climate has an indirect influence on the occurrence and severity of fires (Whitlock et al., 2003). For example, frequent, light surface fires are considered typical of warm, xeric ponderosa pine (Pinus ponderosa) forests, whereas less frequent, higher-severity or stand-replacing fires are typical of mesic, subalpine forests dominated by lodgepole pine (P. contorta) (Whitlock and Bartlein, 1997; Meyer and Pierce, 2003). As projected changes in climate are expected to be greater in amplitude than those during the Holocene (IPCC, 2007), future fire regimes may also be affected by corresponding vegetation shifts (Brunelle et al., 2005; Gavin et al., 2007). Wildfire occurrence can also restructure forest composition, further altering future fire regimes (Keane et al., 1990; Whitlock et al., 2003; Fisher et al., 2009).

Shorter term (10²–10⁰ year) climate fluctuations are also associated with wildfire occurrence in the western US. In the southwestern US, for example, interannual, annual, and interdecadal climate variability, driven by the El Niño Southern Oscillation (ENSO) and Pacific Decadal Oscillation (PDO), are strongly related to drought and wildfire occurrence (Swetnam and Betancourt, 1998; McCabe et al., 2004; Holden et al., 2007). Because low severity fires, burning primarily grasses and understory have historically burned most of the area in these systems, fuel loading can be substantially increased in a few wet years prior to drought (Swetnam and Betancourt, 1998). However, in northern mountain ecoprovinces, (i.e., high elevation subalpine forests, which naturally experience highseverity fires of low frequency) variability in ENSO or climate during antecedent years may not control regional synchrony of fires (Morgan et al., 2008). Instead, large and regionally synchronized fires are more closely related to warm and dry conditions during the year in which they occur (Heyerdahl et al., 2008). This is potentially a result of depleted canopy fuel moisture through climatic preconditioning by low precipitation and high evapotranspiration (Heyerdahl et al., 2008; Morgan et al., 2008; Littell et al., 2009). One of the changes noted in the western U.S. is increased interannual variability in streamflows (Jain et al., 2005; Pagano and Garen, 2005; Hamlet and Lettenmaier, 2007; Luce and Holden, 2009), suggesting a potential linkage between anthropogenic climate change and more intensely dry years leading to increased wildfire in this region.

2.3. Recent climate change effects on hydrology and wildfire: implications for sediment yields

Over that last five decades in the western US, changes in hydrology indicate a drying of the regional climate and a general warming trend (e.g., Hamlet and Lettenmaier, 1999, 2007; Mote et al., 2005; Luce and Holden, 2009; Clark, 2010). Greater variability in climate and more extremes in temperature and precipitation are also predicted to coincide with this general warming trend (Easterling et al., 2000; Jain et al., 2005; Pagano and Garen, 2005). Specific extremes include more frequent disturbance weather, such as summer drought, and intense storms and floods (Overpeck et al., 1990). Over the next 50 years, drought is expected to be more spatially extensive and intense (Easterling et al., 2007; Hughes and Diaz, 2008; Overpeck and Udall, 2010).

Because of the direct effect of climate change on fire weather (temperature, precipitation, wind, humidity), the extent and frequency of wildfires are expected to increase in the next several decades, as future increases in temperature are likely to extend the fire season throughout the western US and Canada (Gillett et al., 2004; McKenzie et al., 2004; Westerling et al., 2006; Flannigan et al., 2009). Mid-elevation Northern Rockies forests are expected to show the greatest increase in wildfire in response to increased spring and summer temperatures and earlier snowmelt (McKenzie et al., 2004). The combined effect of warming trends and stronger short-term variations in climate, which increase drought, wildfire, and intense storms, will most likely enhance the potential for erosion and sediment delivery through alterations in vegetation, which ultimately control hillslope stability and sediment production. If climate change enhances climate variability (Jain et al., 2005; Pagano and Garen, 2005; Luce and Holden, 2009) and leads to more intense and frequent extreme events (Easterling et al., 2000; Hamlet and Lettenmaier, 2007), then such storms could enhance debris-flow occurrence and lead to pulses of sediment, especially when superimposed on the enhanced potential for wildfire, which is already evident from the large area of the western US burned within the last 3 decades (Westerling et al., 2006). Despite human-caused ignition in many cases over this time, climate drivers appear to be the most important control on wildfire occurrence (Westerling et al., 2003).

In an example from the semi-arid shrubland and grassland environments of the southwestern US, some argue that the cutting and filling cycles of arroyos are driven by vegetation–erosion feedbacks under fluctuating climate (Miller and Leopold, 1961; Balling and Wells, 1990; Hereford, 2002), whereas others have invoked non-climate-related, internal, geomorphic processes (Schumm and Hadley, 1957; Schumm and Parker, 1973). Despite this uncertainty, several cases from the southwestern US illustrate the modulating effect of vegetation response to climate shifts and the subsequent effects on erosion and sediment yield (McFadden and McAuliffe, 1997; Hereford, 2002; McAuliffe et al., 2006). Vegetation cover is reduced during dry periods, which primes the landscape by reducing soil strength and leads to gully erosion resulting from flooding during the subsequent wet period.

These processes, although potentially controlled by different driving factors, are analogous to the role that climate variability has on wildfire occurrence in the western US. While the details of the specific processes are different, the indirect pathway through alterations in vegetation is similar. In semi-arid basins of the western US, drought can precondition forests for greater susceptibility to fire. Burned areas are then physically conditioned for either intense summer storms, or rain-on-snow events to drive enhanced erosion and increases in sediment yield, particularly when climate variation enhances the likelihood of stand-replacing fires (Pierce et al., 2004; Cannon and DeGraff, 2008).

3. Potential for management intervention in sediment yields in forested basins

The expectation that sediment yields in semi-arid mountain basins will increase in response to projected warming and increased climate variability, raises a critical and practical question: Is it possible to adjust land management approaches to ameliorate anticipated increases in sediment yield? Potential approaches for reducing sediment through land management include post-fire stabilization, suppression of fire and fire severity, and attention to other anthropogenic sources of sediment (e.g., roads, logging, grazing, mining). Determining the most effective method depends on the relative contribution of each source, management resources and objectives, and feasibility of actions.

Post-fire stabilization is widely held to be ineffective for delivery from major storms (Robichaud et al., 2000), and is generally too expensive and uncertain to be applied beyond short term protection of life and property. Attempting to reduce the role of fire in the landscape through a combination of increased fire suppression and fuel treatments to aid suppression is similarly an expensive and uncertain proposition. Suppressing fire without maintaining reduced fuel levels by alternative means can lead to fuel buildup with negative consequences for subsequent fire control and fire severity (Agee, 1993), which entails ongoing costs. As a consequence, it is most commonly applied near human habitation, in the "wildland–urban interface." Apart from these economic constraints, there are several areas of uncertainty ranging from effectiveness of fuel treatments (Stephens and Moghaddas, 2005), to whether suppression might be effective in a changed climate (Westerling et al., 2006), to tradeoffs between harvest and wildfire in sediment production (Istanbulluoglu et al., 2004), and consequences for aquatic ecosystems (Bisson et al., 2003; Reeves et al., 2006; Rieman et al., 2010).

Given these limitations, mitigation of more discrete land-use related sediment sources may provide the greatest opportunity for land managers to offset the increased sediment yield resulting from widespread vegetation disturbances. In semi-arid basins influenced by wildfire, forest management practices such as timber harvest and wildfire suppression have created unpaved road systems that dissect many watersheds (Gucinski et al., 2001; Jones et al., 2000). Forest roads are widely recognized to increase sediment supplied to forest streams by altering hillslope hydrology and sediment flux (Megahan, 1974; Reid and Dunne, 1984; Ziegler and Giambelluca, 1997; Luce and Black, 1999; Croke and Mockler, 2001; MacDonald et al., 2001; Wemple et al., 2001; Arnáez et al., 2004), thereby reducing water quality and aquatic habitat suitability (Lee et al., 1997). The combined effect of low infiltration capacity of road surfaces (Luce and Cundy, 1994) and interception of surface flow and throughflow by cutslopes (Wemple and Jones, 2003) is increased surface runoff (Luce, 2002), leading to frequent erosion from the road surface (many events per year) and periodic mass failures from the adjacent hillslopes (Montgomery, 1994; Ziegler et al., 2004; Sidle, 2005). Improvement and removal of forest roads is another approach available to land managers to effectively reduce sediment inputs (Luce, 1997; Madej, 2001; Switalski et al., 2004). Although road networks can be extensive, with numerous processes producing sediment to and from roads, the potential reduction in sediment yields available from road mitigation in large basins has not been quantified.

In addition to practices that reduce sediment delivery from roads, management of other anthropogenic sources of sediment (e.g., logging, mining, grazing, agriculture) may further offset climaterelated increases in sediment yield. For example, altering the location, type and frequency of logging, as well as treating the site after timber harvest (e.g., replanting hillslopes and decommissioning logging roads), can substantially reduce associated erosion (e.g., Haupt and Kidd, 1965; Swanston, 1970; 1976; Swanson et al., 1987; Gray and Megahan, 1981; Chamberlin et al., 1991; Megahan et al., 1992; 1995). As with climate change, increased sediment yields following logging result from vegetation disturbance; exposure of bare soils accelerates surface erosion, loss of forest interception and transpiration increases soil pore pressure, and loss of root strength destabilizes shallow hillslope soils, increasing the potential for shallow landsliding in both humid and semi-arid landscapes (Rice et al., 1969; Swanston, 1970; 1974; Burroughs and Thomas, 1977; Gresswell et al., 1979; Gray and Megahan, 1981; Ziemer, 1981; Sidle et al., 1986; Johnson et al., 2000; Montgomery et al., 2000; Schmidt et al., 2001). Logging roads exacerbate this erosion and commonly produce greater erosion per unit area, but their overall extent is small compared to the area of timber harvest (Megahan, 1986). Although logging has declined in the western US over the last few decades, legacy sediment stored within the fluvial system may continue to affect channel morphology and aquatic habitat (e.g., Megahan et al., 1980; 1992; Madej and Ozaki, 1996), but few mitigation strategies have been developed. Mining activities during the last two centuries in the western US have also created extensive legacy sediment (James, 1991; 1999; Nelson et al., 1991; Wohl, 2006). Protection or removal of mine tailings, stable

channel designs, and bank protection using riparian plantings have been used to reduce sediment supplied from historic mining (Kondolf et al., 2002; Densmore and Karle, 2009), while potential failure of tailings ponds, where sediment is retained, may pose a continuous risk, especially in controlling contaminated sediments (Macklin et al., 2006). Managing riparian and floodplain vegetation can also reduce remobilization of contaminated floodplain sediments (Smith, 2004). In addition to mining, livestock grazing has affected sediment yields in the western US over the last two centuries by altering vegetation, hillslope erosion, and streambank stability (Leopold, 1924; Platts, 1981). Strategies for reducing sediment from grazing include livestock exclusion from riparian areas and altering the timing and type of grazing animals (Kauffman and Krueger, 1984; Platts, 1991; Magilligan and McDowell, 1997; Belsky et al., 1999). Whether management efforts can offset climate-change-related increases in sediment yield depends on the relative magnitude, frequency, extent, and character of the above sediment supplies.

4. Implications of changing sediment yields for aquatic habitats

The role of disturbance in shaping aquatic habitats is increasingly recognized and incorporated into several dynamic conceptual models in stream ecology, including patch dynamics (Townsend, 1989), the network dynamics hypothesis (Benda et al., 2004b), natural flow regime (Poff et al., 1997), and process domains (Montgomery et al., 1999). Disturbance is a fundamental component to the life histories of most aquatic species (Resh et al., 1988; Dunham et al., 2003), but whether or not a disturbance is beneficial or detrimental to a particular population depends on the nature of the disturbance. A particular disturbance can be classified as either a 'press' or a 'pulse', according to the duration of the event compared to the lifespan of the longest lived individuals that are affected (Detenbeck et al., 1992). In general, population recovery time is less for pulse disturbances than for press disturbances (Detenbeck et al., 1992; Rieman et al., 1997). As such, the ecological consequences of sediment chronically supplied from roads (press), may be more detrimental than from sediment periodically supplied from post-fire debris flows (pulse).

Nevertheless, debris flows can produce, rapid, dramatic change, causing: (1) extensive channel reorganization along their runout path (Cenderelli and Kite, 1998; Dunham et al., 2007); (2) deposition of massive deposits of sediment and wood at their terminus, frequently expressed as a tributary fan that temporarily blocks or diverts the receiving channel (Benda et al., 2003, 2004a; Lewicki et al., 2006); and (3) a downstream wave of sediment and wood that alters channel morphology, substrate size, and bed stability (Sutherland et al., 2002; Cui and Parker, 2005; Brummer and Montgomery, 2006; Ferguson et al., 2006; Lisle, 2008; Lewicki et al., 2006). Channel aggradation above the debris fan and along the path of the downstream wave of sediment increases flood risk and can destabilize channel morphology. Despite the dramatic nature of debris-flow disturbances and their potential impacts to river corridor infrastructure, salmonids and other aquatic organisms have evolved with, and are adapted to, these disturbances. For example, opportunistic salmonids will spawn along the margins of recently deposited debris fans, which can supply suitable spawning gravels to locations that may otherwise be too coarse for spawning (Lewicki et al., 2006). Similarly, reorganized channels along debris-flow runout paths are rapidly re-colonized by neighboring salmonid populations, with fish exhibiting accelerated rates of maturity in response to living in these hostile environments (i.e., wide, shallow channels with little riparian shade or cover; Rosenberger et al., 2005; 2011). Climate-related increases in the frequency of debris flows could have a positive effect on aquatic populations by increasing the spatial heterogeneity of habitat patches within river networks and promoting greater diversity of species or life histories (Reeves et al., 1995; Bisson et al., 2009). Alternatively, climate-driven changes in the frequency, magnitude, and spatial extent of debris-flow disturbances could negatively impact aquatic populations if these disturbances overwhelm the spatial distribution of a given metapopulation and its ability to absorb such disturbances (Dunham et al., 2003; Miller et al., 2003).

Ecologically, climate-related increases in fine sediment (material < 6 mm) are particularly detrimental. High supplies of fine sediment can fill pools (Lisle and Hilton, 1992; Wohl and Cenderelli, 2000), decrease bed stability (Dietrich et al., 1989; Wilcock, 1998; Lisle et al., 2000), and smother gravel spawning beds (Lisle, 1989), decreasing the survival to emergence of salmonid embryos by reducing intragravel flow of oxygen (Everest et al., 1987; Greig et al., 2005; 2007; Lapointe et al., 2004; Tonina and Buffington, 2009), and by entombing alevins (Hausel and Coble, 1976; Bjornn and Reiser, 1991). Fine sediment can also impact the growth and survival of juvenile salmonids that have emerged from the streambed (Suttle et al., 2004). The size of fine sediment relative to that of the substrate is an important control on the extent of fine sediment infiltration (e.g., Einstein, 1968; Beschta and Jackson, 1979; Cui and Parker, 1998), as is the rate of sediment supply (Wooster et al., 2008). Fine sediment may comprise a substantial proportion of debris-flow inputs, but the pulsed nature of these events suggests that they are less ecologically damaging than chronic supplies of fine sediment from forest roads.

5. Case study: central Idaho

In forested mountain basins of central Idaho, wildfire and forest roads are the dominant natural and anthropogenic disturbances leading to increased sediment delivery. In the following sections, we synthesize studies from central Idaho in terms of the processbased interactions among climate, wildfire, and hydrology as discussed above to explore questions about how much sediment yield might change, the potential to mitigate those changes, and the relative effects of such efforts on water resource infrastructure and aquatic ecosystems.

5.1. Physical setting

The study area is characterized by steep mountainous terrain underlain by a variety of rock types that locally influence the volume and caliber of sediment supply, but is dominated by the Idaho batholith, which is characterized by coarse-textured, highly erodible granitic soils, and regolith-mantled hillslopes (Fig. 2; Clayton and Megahan, 1997). Wildfires are an important natural disturbance in this region. Combined with the above hillslope characteristics, extreme post-fire runoff and mass failures tend to produce a large proportion of the overall sediment vield (Meyer et al., 2001). Similar to other mountain basins in western North America, the hydrology is dominated by snow processes, with a summer-dry period (Whitlock and Bartlein, 1993; Whitlock et al., 2008; Moody and Martin, 2009). A substantial portion of the basins in central Idaho are within National Forests, where management issues include: wildfire, water supply, and aquatic ecology. Historic anthropogenic disturbances also include mining, grazing, and logging. Although legacy sediments from these activities may contribute to sediment yields in this region, it is difficult to isolate this sediment from current sources, limiting potential management. This region of central Idaho encompasses the headwaters for water supply to much of the Salmon River Basin (the principal tributary to the lower Snake River) and important downstream water resource infrastructure (the four lower Snake River dams: Lower Granite, Little Goose, Monumental, and Ice Harbor, Fig. 2). Increased sediment yields from these basins, therefore, have societal consequences, such as reservoir sedimentation and potential flooding near major dams along the lower Snake River. Of the 84,370 km² contributing sediment to the lower Snake River, 21% is designated wilderness, and 35% is non-wilderness National Forest (Fig. 2). The Salmon River and Clearwater River (excluding the impounded North Fork Clearwater), comprise a total of 64% of the basin contributing sediment to the lower Snake River.

5.2. Potential effects of climate change on sediment yields in central Idaho

The potential for climate change to alter sediment yields in large basins within central Idaho is conceptualized in Fig. 3 in terms of interactions between changes in hydroclimate, wildfire, and the dominant erosional processes. As described earlier, climate change is expected to increase wildfire size and severity in semi-arid basins of the western US. In central Idaho, a trend is already apparent from the large area burned within the last 10–20 years (Fig. 2; Westerling et al., 2006; Pierce and Meyer, 2008).

Changes in the magnitude of sediment yield due to recent increases in wildfire activity in central Idaho could be surprisingly large compared to short-term yields reported for the 1920s-2000s (Fig. 4). The shortterm yields are about an order of magnitude smaller than estimates of long-term erosion rates determined from cosmogenic analysis of fluvial sediments (Fig. 4). Although these differences may stem, in part, from methodology, they more likely result from differences in the length of record for each approach and a lack of fires throughout the study area for most of the 20th century (Morgan et al., 2008). Istanbulluoglu et al. (2004) demonstrated that the mechanism driving higher long-term sediment yields in smaller catchments (<25 km²) was rare, post-fire, erosional events (recurrence intervals on the order of 100-200 years.) that are typically 2 orders of magnitude larger than the long-term average yields (Fig. 4), and are followed by long periods of relative quiescence. In the last decade, over 20% of the basin has experienced stand-replacing fires, many of which have led to post-fire debris flows (Meyer et al., 2001; Shaub, 2001; Istanbulluoglu et al., 2003; Miller et al., 2003; Lewicki et al., 2006; Cannon et al., 2010). This suggests that the next few years to decades could see basin-scale sediment yields close to or possibly above the long-term average rate of $146 \text{ T km}^{-2} \text{ year}^{-1}$; values substantially larger than recent short-term yields that likely represent a period of wildfire quiescence (Fig. 4).

Climate change is also expected to alter the storms that drive hillslope erosion and mass failures following fire (Fig. 3). In central Idaho, both high-intensity, short-duration thunderstorms in the summer and rain-on-snow events in the winter at intermediate elevations can drive subsequent erosion and mass wasting events (Meyer et al., 2001; Miller et al., 2003). In the western US, the largest reduction in the fraction of precipitation falling as snow has occurred at locations of moderate warming near typical rain-snow transitions (Knowles et al., 2006). Given the relatively large proportion of terrain in central Idaho at intermediate elevations (Tennant and Crosby, 2009), and that 60% of the increase in large wildfires over the last several decades has occurred in mid-elevation forests of the Northern Rockies where fire suppression has had little effect (Westerling et al., 2006), such warming and hydroclimatic shifts may increase sediment yields through regional synchrony in processes. Furthermore, intermediateelevation slopes in central Idaho are commonly steeper than the rest of the terrain, enhancing the potential for increased post-fire sediment production from rain-on-snow events (Miller et al., 2003).

In addition to affecting the processes driving sediment delivery to streams from hillslopes, climate-related changes in basin hydrology can modify the transport and distribution of sediment through the fluvial network, which can have direct implications for downstream infrastructure and water resource management. Much of the study

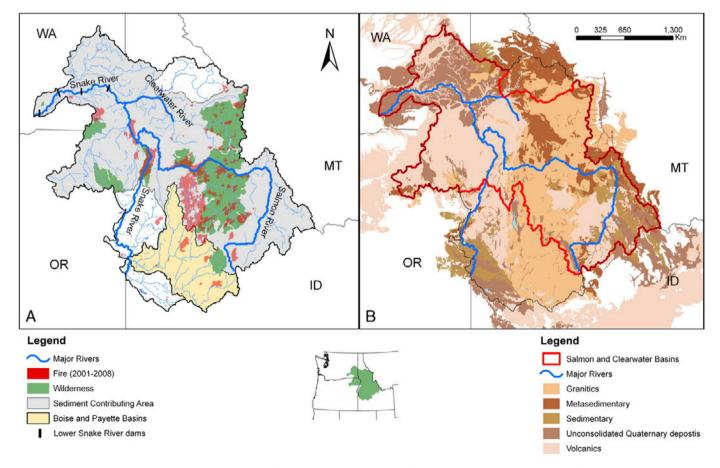


Fig. 2. Lower Snake River study area. Panel A. shows major rivers, four Lower Snake dams, area contributing sediment to these reservoirs, recent fire perimeters (2001–2008), and designated wilderness and roadless areas. The Payette River and Boise River, where many post fire and road sediment studies have been performed, are also shown. Panel B. shows boundaries of the Salmon and Clearwater basins and dominant rock types.

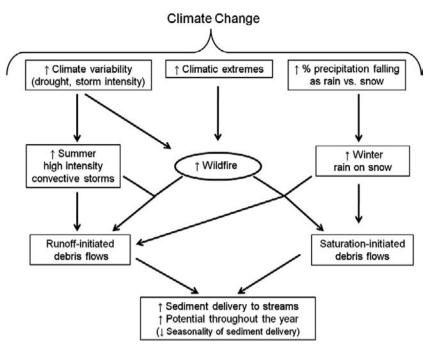


Fig. 3. Conceptual pathways for climate-driven changes to sediment yield. The cumulative effect of climate-driven changes in hydrology and wildfire characteristics (frequency, severity, and area burned), leads to greater potential for sediment delivery throughout the year via two mechanisms of post-fire debris flow generation (runoff- vs. saturation-initiated debris flows).

area is composed of steep, confined channels that are competent to transport coarse bed load material during typical flood events (i.e., bankfull discharge; Fig. 5). However, bed load transport in coarsegrained rivers is a slow process, with material typically moving short distances (on the order of a fraction to tens of channel widths) during typical flood events (Hassan and Church, 1992; Gintz et al., 1996; Haschenburger and Church, 1998; Ferguson et al., 2002; Lenzi, 2004; Lamarre and Roy, 2008). Furthermore, lower-gradient unconfined reaches within the stream network have low competence (Fig. 5, circled reaches) and are long-term sediment storage zones, effectively slowing down bed load transport rates through the system. Depending on the spatial extent of these low-gradient unconfined reaches

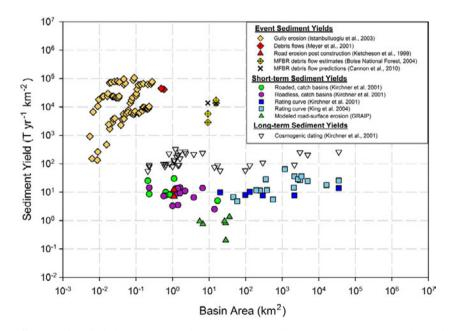


Fig. 4. Sediment yield as a function of basin area for individual erosional events, short-term averages, and long-term averages in mountain basins of central Idaho. Individual post-fire erosional events include debris flows (Meyer et al., 2001) and gully erosion from the North Fork Boise River (Istanbulluoglu et al., 2003) and debris flows in the Middle Fork Boise River (MFBR, field estimates (Boise National Forest, 2004) and predictions (Cannon et al., 2010)). Long-term basin averages are from cosmogenic analysis of fluvial sediments (Kirchner et al., 2001). Short-term averages for small basins (<20 km²) are from catchbasin dams (1950s–1980s; Kirchner et al., 2001) and are subdivided by the presence or absence of roads. Short-term averages for larger basins are predicted from sediment rating curves and daily stream flows (1920–2000; Kirchner et al., 2001), supplemented with data from King et al. (2004) using the same methods and period of record as that of Kirchner et al. (2001). Basin-average road-surface erosion is predicted from GRAIP (Black et al., 2010), with values updated from Prasad (2007) based on measurements of road-surface erosion from the Middle Fork Payette watershed (Black, unpub. data). Event-based road-surface erosion values are from observed, post-construction erosion (4-year average yield, Ketcheson et al., 1999).

within a given study region, climate-driven changes in the supply and transport of bed load material may not be realized to downstream reservoirs for centuries to millennia.

However, the bulk of fluvial sediment yields are composed of suspended- and wash-load material (sands and silts), which will be rapidly transported through mountain river networks (Whiting et al., 2005) to downstream infrastructure. The supply of this type of material is particularly high in the Idaho batholith due to the abundance of sparsely vegetated, grussy soils. Hence, climate-related increases in the supply and transport of fine material could significantly impact reservoir capacity and operation within the lower Snake River basin during operational time scales.

Increased sediment yields resulting from climate change also have the potential to overwhelm channel transport capacity, causing aggradation and morphologic adjustment, particularly for alluvial response reaches (Montgomery and Buffington, 1997; Pierce et al., 2011). Climate-driven reductions in streamflow and transport capacity could further exacerbate such response, but may be offset to some degree by increased flow variability and more frequent occurrence of floods larger than the mean annual value, which should promote increased sediment transport and more dynamic channel conditions (Molnar, 2001; Andrews and Vincent, 2007; Buffington, in press). Data from the study area indicate that these mountain channels are currently supply limited, offering some resilience to increased sediment loads (Fig. 6). In general, the significance of climate-driven changes in sediment supply and transport capacity depends on the initial conditions of the system (supply- vs. transportlimited), proximity to the threshold between these two states (solid line in Fig. 6), and whether climate change causes the system to switch states (cross the threshold). Within central Idaho, areas with the greatest potential for state transition are the lower-gradient and lower-competence reaches (Fig. 5).

5.3. Potential to ameliorate changes in sediment yield in the face of climate change

Climate-related changes in sediment yield for the study area offer challenges to managers of both aquatic ecosystems and water resource infrastructure. As mentioned earlier, watersheds in central Idaho host several threatened and endangered aquatic species, while providing the source waters for large infrastructure on the lower Snake River. For aquatic managers, an increase in the spatial coverage and temporal frequency of post-fire erosional events has unknown consequences, although theoretical and recent empirical evidence suggests the changes could be relatively benign because of the pulsed nature of these events (Dunham et al., 2003; Bisson et al., 2009). Increased chronic supplies of fine sediment from roads, however, could be detrimental. For managers of downstream water resource infrastructure, issues with reservoir sedimentation, including the increased potential for flooding near the head of reservoirs receiving sediment, poses an even greater challenge (Dunbar et al., 2010). Although engineering solutions may be available, seeking joint benefit through restoration and suppression of sediment yields from upstream landscapes poses an intriguing option.

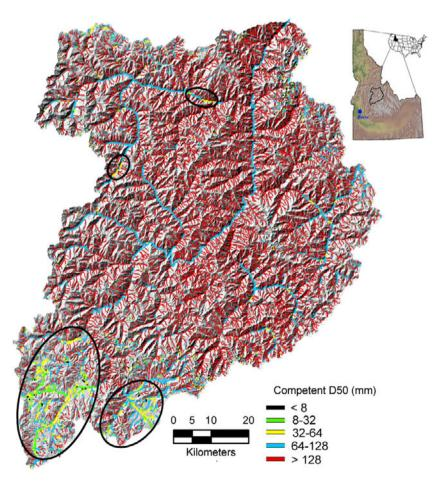


Fig. 5. Spatial distribution of bankfull competence (median grain size (D_{50}) that can be moved as bed load by bankfull flow) within the Middle Fork Salmon River, central Idaho. Competent grain size is determined from the Shields equation: $D_{50} = \rho ghS / [(\rho_s - \rho)g\tau^*_{c50}]$, where ρ and ρ_s are fluid and sediment densities, respectively, g is gravitational acceleration, h is bankfull flow depth, S is channel slope, and τ^*_{c50} is the critical Shields stress for motion of D_{50} , defined according to Lamb et al. (2008) as $\tau^*_{c50} = 0.15S^{0.25}$. Circled reaches are long-term bed load storage zones (low-gradient, unconfined channels with relatively low competence). The overall lack of mid-network storage zones indicates that bed load transport through this sub-basin is relatively fast and efficient.

A critical question is whether landscape restoration focused on land management activities or wildfire offers practical reductions in sediment loads. Although land management activities, particularly those associated with forest harvest and roads have long been held as dominant sediment sources in forested landscapes (Brown and Krygier, 1971; Megahan and Kidd, 1972; Reid et al., 1981; Grayson et al., 1993; MacDonald et al., 1997; Ziegler et al., 2000; Motha et al., 2003), there seems to be an equal recognition of the substantial contribution from individual fires (Brown and Krygier, 1971; Megahan and Molitor, 1975; Klock and Helvey, 1976; Shakesby and Doerr, 2006; Moody et al., 2008). The utility of restoration actions depends on our ability to mitigate erosion from various sources and their relative contributions to the sediment budget.

As noted earlier, the general potential for reduction of sediment yields by suppressing delivery from forested hillslopes through a combination of fuel treatments, fire suppression, and post-fire erosion stabilization is limited. This potential is further decreased by the large area of designated wilderness in central Idaho (Fig. 2; 21% of the basin contributing sediment to the lower Snake River). Furthermore, an understanding of coupled forest and aquatic ecosystems leads us to recognize that it might be an ecologically misdirected effort (Miller and Urban, 2000; Rieman et al., 2010). Climatic disturbances such as drought have played a long-term role in both regulating fuel supplies and fire regimes (Pierce and Meyer, 2008), and the associated hillslope disturbances have been important for replenishing gravels and wood for aquatic ecosystems (Reeves et al., 1995). This leaves road restoration as an outstanding opportunity for reducing sediment yields in ways that could benefit both aquatic ecosystems and reservoir managers. Furthermore, reduced snow cover duration in a warmer climate (Barnett et al., 2008; Brown and Mote, 2009) is likely to increase the period of snow free conditions on forest roads and time available for sediment production, supporting the need for road improvement or removal.

We can return to Fig. 4 for some insights about the potential reductions of sediment yield from roads. In the short term, sediment yields from individual fire-related events in this region are three orders of magnitude greater than those from experimental basins with roads (on the order of $10^4 \, \text{T km}^{-2} \, \text{year}^{-1}$ compared to

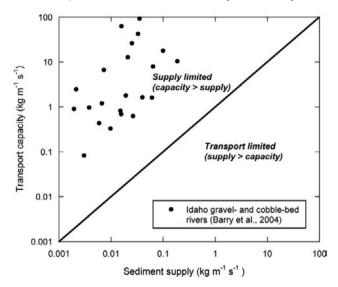


Fig. 6. Predicted values of bed load transport capacity relative to sediment supply for current conditions in gravel- and cobble-bed rivers of central ldaho, spanning a broad range of drainage areas (16–16,154 km²). Data from Barry et al. (2004), with sediment supply assumed equal to the observed transport rate for the current 2-year discharge (Q_2). Transport capacity predicted from site-specific bed load rating curves expressed as a function of Dietrich et al.'s (1989) q^* (dimensionless index of transport capacity relative to sediment supply; $q_b = \alpha Q_b^{\Omega} = 1.01 \cdot 10^{-9} e^{(17.26q^*)} Q_2^{(3.54-2.33q^*)}$, where q_b is unit bed load transport rate (kg m⁻¹ s⁻¹), and α and β are empirical regression parameters), with q^* set equal to 1 (maximum theoretical transport capacity; Dietrich et al., 1989).

10¹ T km⁻² year⁻¹, respectively; Fig. 4). Comparisons at longer time scales require consideration of the episodicity of fire-related events, recalling that long-term sediment yields are likely controlled by rare, post-fire erosional events (Istanbulluoglu et al., 2004). Short-term sediment yields during the 1950s–1980s (measured from basins without fire, but with some containing forest harvest and roads) were 17 times lower than the longer-term rates across a large range of basin area scales (Fig. 4). Thus, the time-averaged effect of wildfire on sediment yields is still generally expected to be greater than the short-term effect of roads, suggesting that road restoration would provide a relatively minor reduction in sediment loads. In addition, short-term sediment yields from basins with forest roads were not substantially larger than basins without roads (Fig. 4), further illustrating the small effect of forest roads on basin-averaged sediment yields.

Estimates separating road erosion from total catchment yields reinforce this view. In a before-after-control-impact study of two treated basins and one control, road erosion contributing to the basinaverage yield (including cut, fill, and road surface erosion) over the first four years following construction was 12 T km⁻² year⁻¹ and $7 \text{ T km}^{-2} \text{ year}^{-1}$ for 1.2 km/km² and 2.4 km/km² of road, respectively (Ketcheson et al., 1999, red triangles in Fig. 4), compared to $2.5 \text{ T km}^{-2} \text{ year}^{-1}$ for the control basin. Consequently, roads roughly double the sediment yield from small, undisturbed catchments at this level of road density. Because the first few years after road construction have the highest erosion rates (Megahan, 1974), they represent a high estimate of the potential for sediment contribution from roads. However, roads that have been in place for a number of years offer more typical opportunities for sediment reduction. Modeling of road erosion in the South Fork Payette River Basin (Prasad, 2007) provides further estimates of road contributions. Modeling was performed with a set of GIS-based analysis tools called Geomorphologic Road Analysis and Inventory Package (GRAIP; Black et al., 2010), which distributes sediment eroded from individual road segments based on measured rates of road-surface erosion applied to relationships from Luce and Black (1999, 2001a,b) and the Washington Forest Practices Board (1995). The resulting sediment yields shown in Fig. 4 are updated from Prasad (2007) based on measurements of road-surface erosion from the Middle Fork Payette watershed (T. Black, unpub. data). Roads can contribute substantial amounts of sediment relative to undisturbed forests, but these inputs are small relative to fire-related sediment yields (Fig. 4). The most heavily roaded sub-watershed (6th field Hydrologic Unit), Rock Creek (44 km²), was predicted to have about $3.5 \,\mathrm{T \, km^{-2} \, year^{-1}}$ of road-derived surface erosion for a road density of 2.5 km/km²; two orders of magnitude smaller than the long-term sediment yield related to fire (Fig. 4).

Although forest roads in this region have been associated with large sediment inputs resulting from mass wasting events (e.g., Megahan and Kidd, 1972; Montgomery, 1994; Ketcheson and Megahan, 1996; Colombaroli and Gavin, 2010), they are typically singular events and it is difficult to generalize from small samples to estimate the amount of sediment generated from these events over larger basins. Many studies discussing landslides and roads refer to older road building methods that are no longer practiced (e.g. Megahan and Kidd, 1972; Wemple et al., 2001; Keppeler et al., 2003), suggesting the potential for lower sediment production from road-related mass wasting than in the past. Supporting evidence comes from landslide surveys within the South Fork Salmon River. In one area of historical roads, 77% of 89 landslides were attributed to roads in response to two large precipitation events in the winter and spring of 1964-1965 (Jensen and Cole, 1965 as summarized by Seyedbagheri et al., 1987). In a 1997 survey covering a much larger area of the South Fork Salmon, after a similar precipitation event the preceding winter, only 7% of the landslides were from roads (Miller et al., 2003). Without adjusting for area and hydroclimatic events in these two studies, it is difficult to generalize. Nonetheless, the strong contrast in percentage of landslides attributed to roads between these cases suggests that mass wasting resulting from forest roads contributes

less sediment now than in the past, which is most likely a response to improved construction and maintenance practices and a decrease in new road construction. An important caveat is that an increasing backlog of unmaintained roads may present a continuing, if not increasing, hazard (Keppeler et al., 2003), unless decommissioning efforts are pursued.

Furthermore, if we compare the spatial coverage of roads versus burned areas in central Idaho, forest roads cover substantially less area than recent burned areas due, in part, to the extensive designated wilderness. Even in the more heavily managed basins, road coverage is highly variable, with management activity typically focused on a few small areas. As an example, maps from the South Fork of the Salmon River, which has one of the highest basin-average road densities in the region, and a substantial history of forest management (Megahan et al., 1980), show that the amount of area burned is much greater than the area containing road networks (Fig. 7). Furthermore, the fact that roads are distributed in a clustered fashion (Fig. 7), suggests that while road restoration could locally change the sediment supply in basins with high road concentrations, it is unlikely to detectably alter sediment supplies in basins greater than a few hundred square kilometers simply because the overall road density at that scale is limited.

6. Conclusions

Coniferous forests across western North America are experiencing widespread mortality as a result of drought, insect outbreaks, and wildfire associated with climate change (Breshears et al., 2005; Adams et al., 2009; van Mantgem et al., 2009; Allen et al., 2010). In many of these landscapes, wildfires and subsequent storms commonly result in the delivery of large, infrequent pulses of sediment to fluvial systems. Climate-modulated interactions among vegetation, wildfire, and hydrology suggest that sediment yields will likely increase in response to climate change. Within central Idaho, recent climatedriven increases in wildfire burn severity and extent have the potential to produce sediment yields roughly 10-times greater than those observed during the 20th century. Although coarse sediment is important for forming aquatic habitats, an order of magnitude increase in total sediment yields may have short-term negative consequences to biota, many of which are already threatened and endangered due to a long history of anthropogenic disturbance (Nehlsen et al., 1991; Montgomery, 2003). In addition, these elevated sediment yields are probably outside of the range of expectations for downstream reservoirs, which may have consequences for reservoir management and life expectancy.

Because downstream aquatic ecosystems and water resource infrastructure may be sensitive to these changes in sediment yield, there is interest in the potential benefits of large-scale landscape restoration practices to reduce sediment, either through reduction of fire-related sediment or road decommissioning and improvement. Improved grazing management may be a potential option to reduce sediment, but its impact on basin-average sediment yield is likely low in comparison to other disturbances on forest lands (Trimble and Mendel, 1995; Clayton and Megahan, 1997). Similar to roads, however, local impacts of grazing on channel morphology and sediment delivery can be substantial, and those impacts are the primary focus of current management for aquatic habitat (e.g., Kershner et al., 2004). Future research on the cumulative effects of grazing on basin-scale sediment yield would improve management decisions focused at this scale.

A growing body of literature is discouraging further interference in natural landscape disturbance processes, such as fire and post-fire erosion, because the dynamic response to such disturbances may help maintain more diverse ecosystems that are more resilient to changed climates (Dunham et al., 2003; DellaSala et al., 2004). There is also substantial uncertainty about the efficacy of pre- and post-fire

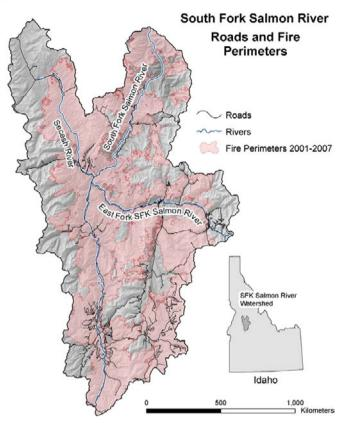


Fig. 7. Spatial coverage of roads and burned areas in the South Fork Salmon River watershed.

treatments for vegetation and hillslope erosion in forested mountain basins (Robichaud et al., 2000). In contrast, road decommissioning is recognized as being largely successful (Switalski et al., 2004). Unfortunately a comparison of sediment inputs from roads contrasted to both the short- and long-term regional sediment yields expected from fire suggest that road decomissioning would do little to decrease the total supply. However, road decommissioning would likely hold local benefits for aquatic ecosystems in terms of reducing detrimental fine sediment inputs.

Acknowledgments

This study was supported by the U.S. Army Corps of Engineers, Walla Walla District, Operation and Management, Programmatic Sediment Management Plan (PSMP). David Nagel contributed to the development and production of figures in GIS. We thank Grant Meyer and an anonymous reviewer for their insightful comments on an earlier draft of this paper.

References

- Adams, H.D., Guardiola-Claramonte, M., Barron-Gafford, G.A., Camilo Villegas, J., Bershears, D.D., Zou, C.B., Troch, P.A., Huxman, T.E., 2009. Temperature sensitivity of droughtinduced tree mortality portends increased regional die-off under global-change-type drought. Proceedings of the National Academy of Sciences 106, 7063–7066.
- Agee, J.K., 1993. Fire Ecology of Pacific Northwest Forests. Island Press, Washington DC. Allen, C.D., Macalady, A.K., Chenchouni, H., Bachelet, D., McDowell, N., Vennetier, M., Kitzberger, T., Rigling, A., Breshears, D.D., Hogg, E.H., Gonzalez, P., Fensham, R., Zhang, Z., Castro, J., Demidova, N., Lim, J., Allard, G., Running, S.W., Semerci, A., Cobb, N., 2010. A global review of drought and heat-induced tree mortality reveals emerging climate change risks for forests. Forest Ecology and Management 259, 660–684.
- Andrews, E.D., Vincent, K.R., 2007. Sand deposition in shoreline eddies along five wild and scenic rivers, Idaho. River Research and Applications 23, 7–20.
- Arkle, R.S., Pilliod, D.S., Strickler, K., 2010. Fire, flow and dynamic equilibrium in stream macroinvertebrate communities. Freshwater Biology 55, 299–314.
- Arnáez, J., Larrea, V., Ortigosa, L., 2004. Surface runoff and soil erosion on unpaved forest roads from rainfall simulation tests in northeastern Spain. Catena 57, 1–14.

- Balling, R.C., Wells, S.G., 1990. Historical rainfall patterns and arroyo activity within the Zuni River drainage basin, New Mexico. Annals of the Association of American Geographers 80, 606–617.
- Barnett, T.P., Pierce, D.W., 2009. Sustainable water deliveries from the Colorado River in a changing climate. Proceedings of the National Academy of Sciences of the USA 106, 7334–7338.
- Barnett, T.P., Pierce, D.W., Hidalgo, H.G., Bonfils, C., Santer, B.D., Das, T., Bala, G., Wood, A.W., Nozawa, T., Mirin, A.A., Cayan, D.R., Dettinger, M.D., 2008. Hunaninduced changes in the hydrology of the western United States. Science 319, 1080–1083.
- Barry, J.J., Buffington, J.M., King, J.G., 2004. A general power equation for predicting bed load transport rates in gravel bed rivers. Water Resources Research 40, W10401.
- Barry, J.J., Buffington, J.M., Goodwin, P., King, J.G., Emmett, W.W., 2008. Performance of bed load transport equations relative to geomorphic significance: predicting effective discharge and its transport rate. Journal of Hydraulic Engineering 134, 601–615.
- Belsky, A.J., Matzke, A., Uselmen, S., 1999. Survey of livestock influences on stream and riparian ecosystems in the western United States. Journal of Soil and Water Conservation 54, 419–431.
- Benda, L., Miller, D., Bigelow, P., Andras, K., 2003. Effects of post-wildfire erosion on channel environments, Boise River, Idaho. Forest Ecology and Management 178, 105–119.
- Benda, L., Andras, K., Miller, D., Bigelow, P., 2004a. Confluence effects in rivers: interactions of basin scale, network geometry, and disturbance regimes. Water Resources Research 40, W05402.
- Benda, L., Poff, N.L., Miller, D., Dunne, T., Reeves, G., Pess, G., Pollock, M., 2004b. The network dynamics hypothesis: how channel networks structure riverine habitats. BioScience 54, 413–427.
- Beschta, R.L., Jackson, W.L., 1979. The intrusion of fine sediments into a stable gravel bed. Journal of Fisheries Research Board of Canada 36, 204–210.
- Bisson, P.A., Rieman, B.E., Luce, C., Hessburg, P.F., Lee, D.C., Kershner, J.L., Reeves, G.H., Gresswell, R.E., 2003. Fire and aquatic ecosystems of the western USA: current knowledge and key questions. Forest Ecology and Management 178, 213–229.
- Bisson, P.A., Dunham, J.B., Reeves, G.H., 2009. Freshwater ecosystems and resilience of Pacific salmon: habitat management based on natural variability. Ecology and Society 14, 45.
- Bjornn, T.C., Reiser, D.W., 1991. Habitat requirements of salmonids in streams. In: Meehan, W.R. (Ed.), Influence of Forest and Rangeland Management on Salmonid Fishes and Their Habitats. American Fisheries Society Special Publication, 19. Bethesda, MD, pp. 83–138.
- Black, T.A., Cissel, R.M., Luce, C.H., 2010. The Geomorphic Road Analysis and Inventory Package (GRAIP) Data Collection Method. USDA Forest Service, Rocky Mountain Research Station. last accessed 28 August, 2010 http://www.fs.fed.us/GRAIP/ downloads/manuals/GRAIP_ManualField2010.pdf.
- Boyer, C., Verhaar, P.M., Roy, A.G., Biron, P.M., Morin, J., 2010. Impacts of environmental changes on the hydrology and sedimentary processes at the confluence of St. Lawrence tributaries: potential effects on fluvial ecosystems. Hydrobiologia 647, 163–183.
- Breshears, D.D., Cobb, N.S., Rich, P.M., Price, K.P., Allen, C.D., Balice, R.G., Romme, W.H., Kastens, J.H., Floyd, M.L., Belnap, J., Anderson, J.J., Myers, O.B., Meyer, C.W., 2005. Regional vegetation die-off in response to global-change-type drought. Proceedings of the National Academy of Sciences of the USA 102, 15144–15148.
- Briffa, K.R., 2000. Annual climate variability in the Holocene: interpreting the message of ancient trees. Quaternary Science Reviews 19, 87–105.
- Brown, G.W., Krygier, J.T., 1971. Clearcut logging and sediment production in the Oregon Coast Range. Water Resources Research 7, 1189–1198.
- Brown, R.D., Mote, P.W., 2009. The response of Northern Hemisphere snow cover to a changing climate. Journal of Climate 22, 2124–2145.
- Brummer, C.J., Montgomery, D.R., 2006. Influence of coarse lag formation on the mechanics of sediment dispersion in a mountain stream, Squire Creek, North Cascades, Washington, United States. Water Resources Research 42, W07412.
- Brunelle, A., Whitlock, C., Bartlein, P.J., Kipfmeuller, K., 2005. Holocene fire and vegetation along environmental gradients in the Northern Rocky Mountains. Quaternary Science Reviews 24, 2281–2300.
- Buffington, J.M., in press. Changes in channel morphology over human time scales. In: Church, M., Biron, P., Roy, A. (Eds.), Gravel-Bed Rivers: Processes, Tools, Environments. Wiley, Chichester.
- Bull, W.B., 1991. Geomorphic Responses to Climate Change. Oxford University Press, New York.
- Burroughs, E.R., Thomas, B.R., 1977. Declining root strength in Douglas-fir after falling as a factor in slope stability. USDA Forest Service, Intermountain Forest and Range Experiment Station Research Paper INT-190. 27 pp.
- Cannon, S.H., DeGraff, J., 2008. The increasing wildfire and post-fire debris-flow threat in western USA, and implications for consequences of climate change. In: Sassa, K., Canuti, P. (Eds.), Landslides Disaster Risk Reduction. : Proceedings of 1st World Landslide Forum. Springer-Verlag, Berlin, pp. 177–190.
 Cannon, S.H., Gartner, J.E., 2005. Wildfire-related debris flow from a hazards
- Cannon, S.H., Gartner, J.E., 2005. Wildfire-related debris flow from a hazards perspective. In: Hungr, O., Jacob, M. (Eds.), Debris Flow Hazards and Related Phenomena. Praxis, Springer-Verlag, Berlin, pp. 363–385.
- Cannon, S.H., Gartner, J.E., Parrett, C., Parise, M., 2003. Wildfire-related debris-flow generation through episodic progressive sediment-bulking processes, western USA. In: Rickenmann, D., Chen, C. (Eds.), Debris-Flow Hazards Mitigation: Mechanics, Prediction, and Assessment. Millpress, Rotterdam, pp. 71–82.
- Cannon, S.H., Gartner, J.E., Wilson, R.C., Bowers, J.C., Laber, J.L., 2008. Storm rainfall conditions for floods and debris flows from recently burned areas in southwestern Colorado and southern California. Geomorphology 96, 250–269.

- Cannon, S.H., Gartner, J.E., Rupert, M.G., Michael, J.A., Rea, A.H., Parrett, C., 2010. Predicting the probability and volume of postwildfire debris flows in the intermountain western United States. Geological Society of America Bulletin 122, 127–144.
- Cayan, D.R., Kammerdiener, S.A., Dettinger, M.D., Caprio, J.M., Peterson, D.H., 2001. Changes in the onset of spring in the western United States. Bulletin of the American Meteorological Society 82 (3), 399–415.
- Cenderelli, D.A., Kite, S., 1998. Geomorphic effects of large debris flows on channel morphology at North Fork Mountain, eastern West Virginia, USA. Earth Surface Processes and Landforms 23, 1–19.
- Chamberlin, T.W., Harr, R.D., Everest, F.H., 1991. Timber harvesting, silviculture, and watershed processes. In: Meehan, W.R. (Ed.), Influences of Forest and Rangeland Management on Salmonid Fishes and Their Habitats. : American Fisheries Society Special Publication, 19. Bethesda, MD, pp. 181–205.
- Clark, G.M., 2010. Changes in patterns of streamflow from unregulated watersheds in Idaho, western Wyoming, and northern Nevada. Journal of the American Water Resources Association 46, 486–497.
- Clayton, J.L., Megahan, W.F., 1997. Natural erosion rates and their prediction in the Idaho batholith. Journal of American Water Resources Association 33, 689–703.
- Collins, D.B.G., Bras, R.L., 2008. Climate control of sediment yield in dry lands following climate and land cover change. Water Resources Research 44, W10405.
- Colombaroli, D., Gavin, D.G., 2010. Highly episodic fire and erosion regime over the past 2,000 y in the Siskiyou Mountains, Oregon. Proceedings of the National Academy of Sciences of the USA 107, 18909–18914.
- Coulthard, T.J., Macklin, M.G., 2001. How sensitive are river systems to climate and land-use changes? A model-based evaluation. Journal of Quaternary Science 16, 347–351.
- Coulthard, T.J., Lewin, J., Macklin, M.G., 2005. Modelling differential catchment response to environmental change. Geomorphology 69, 222–241.
- Coulthard, T.J., Lewin, J., Macklin, M.G., 2008. Non-stationarity of basin scale sediment delivery in response to climate change. In: Habersack, H., Piégay, H., Rinaldi, M. (Eds.), Gravel-Bed Rivers VI: From Process Understanding to River Restoration. Elsevier, Amsterdam, pp. 315–329.
- Croke, J., Mockler, S., 2001. Gully initiation and road-to-stream linkage in a forest catchment, southeastern, Australia. Earth Surface Processes and Landforms 26, 205–217.
- Cui, Y., Parker, G., 1998. The arrested gravel-front: stable gravel-sand transitions in rivers. Part 2: General numerical solution. Journal of Hydraulic Research 36, 159–182.
- Cui, Y., Parker, G., 2005. Numerical model of sediment pulses and sediment-supply disturbances in mountain rivers. Journal of Hydraulic Engineering 131, 646–656.
- Cummins, K.W., Lauff, G.H., 1969. The influence of substrate particle size on the microdistribution of stream macrobenthos. Hydrobiologia 34, 145–181.
- DeBano, L.F., 2000. The role of fire and soil heating on water repellency in wildland environments: a review. Journal of Hydrology 231–232, 195–206.
- DellaSala, D.A., Williams, J., Deacon Williams, C., Franklin, J.F., 2004. Beyond smoke and mirrors: a synthesis of fire policy and science. Conservation Biology 18, 976–986.
- Densmore, R.V., Karle, K.F., 2009. Flood effects on an Alaskan stream restoration project: the value of long-term monitoring. Journal of the American Water Resources Association 45, 1424–1433.
- Detenbeck, N.E., DeVore, P.W., Niemi, G.J., Lima, A., 1992. Recovery of temperate-stream fish communities from disturbance: a review of case studies and synthesis of theory. Environmental Management 16, 33–53.
- Dettinger, M.D., Cayan, D.R., 1995. Large-scale atmospheric forcing of recent trends toward early snowmelt runoff in California. Journal of Climate 8, 606–623.
- Dietrich, W.E., Kirchner, J.W., Ikeda, H., Iseya, F., 1989. Sediment supply and the development of the coarse surface layer in gravel-bedded rivers. Nature 340, 215–217.
- Dunbar, J.A., Allen, P.M., Bennett, S.J., 2010. Effect of multiyear drought on upland sediment yield and subsequent impacts on flood control reservoir storage. Water Resources Research 46, WR007519.
- Dunham, J.B., Young, M.K., Gresswell, R.E., Rieman, B.E., 2003. Effects of fire on fish populations: landscape perspectives on persistence of native fishes and nonnative fish invasions. Forest Ecology and Management 178, 183–196.
- Dunham, J.B., Rosenberger, A.E., Luce, C.H., Rieman, B.E., 2007. Influences of wildfire and channel reorganization on spatial and temporal variation in stream temperature and the distribution of fish and amphibians. Ecosystems 10, 335–346.
- Easterling, D.R., Meehl, G.A., Parmesan, C., Changnon, S.A., Karl, T.R., Mearns, L.O., 2000. Climate extremes: observations, modeling, and impacts. Science 289, 2068–2074.
- Easterling, D.R., Wallis, T.W.R., Lawrimore, J.J., Heim Jr., R.R., 2007. Effects of temperature and precipitation trends on U.S. drought. Geophysical Research Letters 34, L20709.
- Einstein, H.A., 1968. Deposition of suspended particles in a gravel bed. Journal of Hydraulic Engineering 94, 1197–1205.
- Everest, F.H., Beschta, R.L., Scrivener, J.C., Koski, K.V., Sedell, J.R., Cederholm, C.J., 1987. Fine sediment and salmonid production: a paradox. In: Salo, E.O., Cundy, T.W. (Eds.), Streamside Management: Forestry and Fishery Interactions. University of Washington Institute of Forest Resources, Seattle, WA, pp. 98–142.
- Ferguson, R.I., Bloomer, D.J., Hoey, T.B., Werritty, A., 2002. Mobility of river tracer pebbles over different timescales. Water Resources Research 38, WR000254.
- Ferguson, R.I., Cudden, J.R., Hoey, T.B., Rice, S.P., 2006. River system discontinuities due to lateral inputs: generic styles and controls. Earth Surface Processes and Landforms 31, 1149–1166.
- Flannigan, M.D., Krawchuk, M.A., de Goot, W.J., Wotton, B.M., Gowman, L.M., 2009. Implications of changing climate for global wildland fire. International Journal of Wildland Fire 18, 483–507.

- Fisher, J.L., Loneragan, W.A., Dixon, K., Delaney, J., Veneklaas, E.J., 2009. Altered vegetation structure and composition linked to fire frequency and plant invasion in a biodiverse woodland. Biological Conservation 2270–2281.
- Florsheim, J.L., Keller, E.A., Best, D., 1991. Fluvial sediment transport in response to moderate storm flows following chaparral wildfire, Ventura County, southern California. Geological Society of America Bulletin 103, 504–511.
- Gavin, D.G., Hallett, D.J., Hu, F.S., Lertzman, K.P., Prichard, S.J., Brown, K.J., Lynch, J.A., Bartlein, P., Peterson, D.L., 2007. Forest fire and climate change in western North America: insights from sediment charcoal records. Frontiers in Ecology and the Environment 5, 499–506.
- Gillett, N.P., Weaver, A.J., Zwiers, F.W., Flannigan, M.D., 2004. Detecting the effect of climate change on Canadian forest fires. Geophysical Research Letters 31, L18211.
- Gintz, D., Hassan, M.A., Schmidt, K.-H., 1996. Frequency and magnitude of bedload transport in a mountain river. Earth Surface Processes and Landforms 21, 433–445.
- Goudie, A.S., 2006. Global warming and fluvial geomorphology. Geomorphology 79, 384–394.
- Gray, D.H., Megahan, W.F., 1981. Forest vegetation removal and slope stability in the Idaho Batholith. USDA Forest Service, Intermountain Forest and Range Experiment Station Research Paper INT-271. 23 pp.
- Grayson, R.B., Haydon, S.R., Jayasuriya, M.D.A., Finlayson, B.L., 1993. Water quality in mountain ash forests—separating the impacts of roads from those of logging operations. Journal of Hydrology 150, 459–480.
- Greig, S.M., Sear, D.A., Carling, P.A., 2005. The impact of fine sediment accumulation on the survival of incubating salmon progeny: implications for sediment management. Science of the Total Environment 344, 241–258.
- Greig, S.M., Sear, D.A., Carling, P.A., 2007. A review of factors influencing the availability of dissolved oxygen to incubating salmonid embryos. Hydrological Processes 21, 323–334.
- Gresswell, S., Heller, D., Swanston, D.N., 1979. Mass movement response to forest management in the central Oregon Coast Ranges. USDA Forest Service, Pacific Northwest Forest and Range Experiment Station Resource Bulletin PNW-84, Portland, OR. 26 pp.
- Gucinski, H., Furniss, J., Ziemer, R.R., Brookes, M.H., 2001. Forest roads: a synthesis of scientific information. USDA Forest Service, Pacific Northwest Research Station, General Technical Report PNW-GTR-509. 103 pp.
- Hamlet, A.F., Lettenmaier, D.P., 1999. Columbia River streamflow forecasting based on ENSO and PDO climate signals. Journal of Water Resources Planning and Management 125, 333–341.
- Hamlet, A.F., Lettenmaier, D.P., 2007. Effects of 20th century warming and climate variability on flood risk in the western U.S. Water Resources Research 43, W06427. Haschenburger, J.K., Church, M., 1998. Bed material transport estimated from the
- virtual velocity of sediment. Earth Surface Processes and Landforms 23, 791–808. Hassan, M.A., Church, M., 1992. The movement of individual grains on the streambed.
- In: Billi, P., Hey, R.D., Thorne, C.R., Tacconi, P. (Eds.), Dynamics of Gravel-bed Rivers. Wiley, Chichester, pp. 159–175. Haupt, H.F., Kidd, W.J., 1965. Good logging practices reduce sedimentation in central
- Idaho. Journal of Forestry 63, 664–670.
- Hausel, D.A., Coble, D.W., 1976. Influence of sand in redds on survival and emergence of brook trout (*Salvelinus fontinalis*). Transactions of the American Fisheries Society 105, 57–63.
- Hereford, R., 2002. Valley-fill alleviation during the Little Ice Age (ca. A.D. 1400–1880), Paria River basin and southern Colorado Plateau, United States. Geological Society of America Bulletin 114, 1550–1563.
- Hessburg, P.F., Agee, J.K., 2003. An environmental narrative of Inland Northwest United States forests, 1800–2000. Forest Ecology and Management 178, 23–59.
- Heyerdahl, E.K., Morgan, P., Riser II, J.P., 2008. Multi-season climate synchronized historical fires in dry forests (1650–1900), Northern Rockies, USA. Ecology 89, 705–716.
- Holden, Z.A., Morgan, P., Crimmins, M.A., Steinhorst, R.K., Smith, A.M.S., 2007. Fire season precipitation variability influences fire extent and severity in a large south-western wilderness area, United States. Geophysical Research Letters 34, L16708.
- Hooke, R.L., 2000. Toward a uniform theory of clastic sediment yield in fluvial systems. Geological Society of America Bulletin 112, 1778–1786.
- Hughes, M.K., Diaz, H.F., 2008. Climate variability and change in the drylands of western North America. Global and Planetary Change 64, 111–118.
- IPCC (Intergovernmental Panel on Climate Change), 2007. Climate Change 2007: Working Group 2: Impacts, adaptation and vulnerability. Intergovernmental Panel on Climate Change, Geneva, Switzerland.
- Isaak, D.J., Luce, C.H., Rieman, B.E., Nagel, D.E., Peterson, E.E., Horan, D.L., Parkes, S., Chandler, G.L., 2010. Effects of climate change and recent wildfires on stream temperature and thermal habitat for two salmonids in a mountain river network. Ecological Applications 20, 1350–1371.
- Istanbulluoglu, E., Bras, R.L., 2006. On the dynamics of soil moisture, vegetation, and erosion: implications for climate variability and change. Water Resources Research 42, W06418.
- Istanbulluoglu, E., Tarboton, D.G., Pack, R.T., Luce, C.H., 2002. A probabilistic approach for channel initiation. Water Resources Research 38, 1325.
- Istanbulluoglu, E., Tarboton, D.G., Pack, R.T., Luce, C.H., 2003. A sediment transport model for incision of gullies on steep topography. Water Resources Research 39, 1103.
- Istanbulluoglu, E., Tarboton, D.G., Pack, R.T., Luce, C.H., 2004. Modeling of the interactions between forest vegetation, disturbances, and sediment yields. Journal of Geophysical Research—Earth Surface 109, F01009.
- Jackson, M., Roering, J.J., 2009. Post-fire geomorphic response in steep, forested landscapes: Oregon Coast Range, USA. Quaternary Science Reviews 28, 1131–1146.

- Jain, S., Hoerling, M., Eischeid, J., 2005. Decreasing reliability and increasing synchroneity of western North American streamflow. Journal of Climate 18, 613–618.
- James, A., 1991. Incision and morphologic evolution of an alluvial channel recovering from hydraulic mining sediment. Geological Society of America Bulletin 103, 723–736.
- James, A., 1999. Time and the persistence of alluvium: river engineering, fluvial geomorphology, and mining sediment in California. Geomorphology 31, 265–290.
- Jensen, F., Cole, G.F., 1965. South Fork of the Salmon River storm and flood report. Unpub. report on file at: USDA Forest Service, Payette National Forest, McCall, ID.
- Johnson, A.C., Swanston, D.N., McGee, K.E., 2000. Landslide initiation, runout, and deposition within clearcuts and old-growth forests of Alaska. Journal of the American Water Resources Association 36, 17–30.
- Jones, J.A., Swanson, F.J., Wemple, B.C., Snyder, K.I., 2000. Effects of roads on hydrology, geomorphology, and disturbance patches in stream networks. Conservation Biology 14, 76–85.
- Kauffman, J.B., Krueger, W.C., 1984. Livestock impacts on riparian ecosystems and streamside management implications ... a review. Journal of Range Management 37, 430–438.
- Keane, R.E., Arno, S.F., Brown, J.K., 1990. Simulating cumulative fire effects in ponderosa pine/Douglas-fir forests. Ecology 71, 189–203.
- Keppeler, E., Lewis, J., Lisle, T., 2003. Effects of forest management on streamflow, sediment yield, and erosion, Caspar Creek experimental watersheds. The First Interagency Conference on Research in the Watersheds. USDA Agricultural Research Service, Washington, DC, pp. 77–82.
- Kershner, J.L., Roper, B.B., Bouwes, N., Henderson, R., Archer, E., 2004. An analysis of stream habitat conditions in reference and managed watersheds on some federal lands within the Columbia River Basin. North American Journal of Fisheries Management 24, 1363–1375.
- Ketcheson, G.L., Megahan, W.F., 1996. Predicting the downslope travel of granitic sediments from forest roads in Idaho. Journal of American Water Resources Association 32, 371–382.
- Ketcheson, G.L., Megahan, W.F., King, J.G., 1999. "R1–R4" and "BOISED" sediment prediction model tests using forest roads in granitics. Journal of the American Water Resources Association 35, 83–98.
- King, J.G., Emmett, W.W., Whiting, P.J., Kenworthy, R.P., Barry, J., 2004. Sediment transport data related information for selected coarse-bed streams and rivers in Idaho. USDA Forest Service, Rocky Mountain Research Station, General Technical Report RMRS-GTR-131. 26 pp.
- Kirchner, J.W., Finkel, R.C., Riebe, C.S., Granger, D.E., Clayton, J.L., King, J.G., Megahan, W.F., 2001. Mountain erosion over 10 yr., 10 k.y., and 10 m.y. time scales. Geology 29, 591–594.
- Kirkby, M.J., Cox, N.J., 1995. A climate index for soil erosion potential (CSEP) including seasonal and vegetation factors. Catena 25, 333–352.
- Kitzberger, T., Brown, P.M., Heyerdahl, E.K., Swetnam, T.W., Veblen, T., 2007. Contingent Pacific–Atlantic Ocean influence on multicentury wildfire synchrony over western North America. Proceedings of the National Academy of Sciences of the USA 104, 543–548.
- Klock, G.O., Helvey, J.D., 1976. Debris flows following wildfire in north central Washington. Proceedings of the Third Inter-Agency Sedimentation Conference. US Water Resources Council, Sedimentation Committee, Washington, DC. x1-91–1-98.
- Knowles, N., Dettinger, M.D., Cayan, D.R., 2006. Trends in snowfall versus rainfall in the western United States. Journal of Climate 19, 4545–4559.
- Knox, J.C., 1993. Large increases in flood magnitude in response to modest changes in climate. Nature 361, 430–432.
- Kondolf, G.M., Piégay, H., Landon, N., 2002. Channel response to increased and decreased bedload supply from land use change: contrasts between two catchments. Geomorphology 45, 35–51.
- Lamarre, H., Roy, A.G., 2008. The role of morphology on the displacement of particles in a step-pool river system. Geomorphology 99, 270–279.
- Lamb, M.P., Dietrich, W.E., Venditti, J.C., 2008. Is the critical Shields stress for incipient sediment motion dependent on channel-bed slope? Journal of Geophysical Research—Earth Surface 113, F02008.
- Lane, S.N., Reid, S.C., Tayefi, V., Yu, D., Hardy, R.J., 2008. Reconceptualising coarse sediment delivery problems in rivers as catchment-scale and diffuse. Geomorphology 98, 227–249.
- Langbein, W.B., Schumm, S.A., 1958. Yield of sediment in relation to mean annual precipitation. Transactions, American Geophysical Union 39, 1076–1084.
- Lapointe, M.F., Bergeron, N.E., Bérubé, F., Pouliot, M.-A., Johnston, P., 2004. Interactive effects of substrate sand and silt contents, redd-scale hydraulic gradients, and interstitial velocities on egg-to-emergence survival of Atlantic salmon (*Salmo salar*). Canadian Journal of Fisheries and Aquatic Science 61, 2271–2277.
- Lee, D.C., Sedell, J.R., Rieman, B.E., Thurow, R.F., Williams, J.E., Burns, D., Clayton, J.L., Decker, L., Gresswell, R., House, R., Howell, P., Lee, K.M., Macdonald, K., McIntyre, J., McKinney, S., Noel, T., O'Connor, J.E., Overton, C.K., Perkinson, D., Tu, K., Van Eimeren, P., 1997. Broadscale assessment of aquatic species and habitats. In: Quigley, T.M., Arbelbiden, S.J. (Eds.), An assessment of Ecosystem Components in the Interior Columbia Basin and Portions of the Klamath and Great Basins: USDA Forest Service, Pacific Northwest Research Station, General Technical Report PNW-GTR-405, vol. III, pp. 1057–1713.
- Lenzi, M.A., 2004. Displacement and transport of marked pebbles, cobbles, and boulders during floods in a steep mountain stream. Hydrological Processes 18, 1899–1914.
- Leopold, A., 1924. Grass, brush, timber, and fire in southern Arizona. Journal of Forestry 22, 1–10.

Lewicki, M., Buffington, J.M., Thurow, R.F., Isaak, D.J., 2006. Numerical model of channel and aquatic habitat response to sediment pulses in mountain rivers of central Idaho. Eos, Transactions, American Geophysical Union, 87. Fall Meeting Supplement, Abstract H51B-0481.

- Lisle, T.E., 1989. Sediment transport and resulting deposition in spawning gravels, north coastal California. Water Resources Research 25, 1303–1319.
- Lisle, T.E., 2008. The evolution of sediment waves influenced by varying transport capacity in heterogeneous rivers. In: Habersack, H., Piégay, H., Rinaldi, M. (Eds.), Gravel-Bed Rivers VI: From Process Understanding to River Restoration. Elsevier, Amsterdam, pp. 443–472.
- Lisle, T.E., Hilton, S., 1992. The volume of fine sediment in pools: an index of sediment supply in gravel-bed streams. Water Resources Bulletin 28, 371–383.
- Lisle, T.E., Nelson, J.M., Pitlick, J., Madej, M.A., Barkett, B.L., 2000. Variability of bed mobility in natural, gravel-bed channels and adjustments to sediment load at local and reach scales. Water Resources Research 36, 3743–3755.
- and reach scales. Water Resources Research 36, 3743–3755. Littell, J.S., McKenzie, D., Peterson, D.L., Westerling, A.L., 2009. Climate and wildfire area burned in western U.S. ecoprovinces, 1916–2003. Ecological Applications 19, 1003–1021.

Luce, C.H., 1997. Effectiveness of road ripping in restoring infiltration capacity of forest roads. Restoration Ecology 5, 265–270.

- Luce, C.H., 2002. Hydrological processes and pathways affected by forest roads: what do we still need to learn? Hydrological Processes 16, 2901–2904.
- Luce, C.H., Black, T.A., 1999. Sediment production from forest roads in western Oregon. Water Resources Research 35, 2561–2570.
- Luce, C.H., Black, T.A., 2001b. Effects of traffic and ditch maintenance on forest road sediment production. Proceedings of the Seventh Federal Interagency Sedimentation Conference. US Subcommittee on Sedimentation, Washington, DC, pp. V67–V74.
- Luce, C.H., Black, T.A., 2001a. Spatial and temporal patterns in erosion from forest roads. In: Wigmosta, M.S., Burges, S.J. (Eds.), Influence of Urban and Forest Land Uses on the Hydrologic–Geomorphic Responses of Watersheds. American Geophysical Union, Washington, DC, pp. 165–178.
- Luce, C.H., Cundy, T.W., 1994. Parameter identification for a runoff model for forest roads. Water Resources Research 30, 1057–1069.
- Luce, C.H., Holden, Z.A., 2009. Declining annual streamflow distributions in the Pacific Northwest United States, 1948–2006. Geophysical Research Letters L16401.
- Lyon, J.P., O'Connor, J.P., 2008. Smoke on the water: can riverine fish populations recover following a catastrophic fire-related slug? Austral Ecology 33, 794–806.
- MacDonald, L.H., Anderson, D.M., Dietrich, W.E., 1997. Paradise threatened: land use and erosion on St. John, US Virgin Islands. Environmental Management 21, 851–863.
- MacDonald, L.H., Sampson, R.W., Anderson, D.M., 2001. Runoff and road erosion at the plot and road segment scales, St John, US Virgin Islands. Earth Surface Processes and Landforms 26, 251–272.
- Macklin, M.G., Brewer, P.A., Hudson-Edwards, K.A., Bird, G., Coulthard, T.J., Dennis, I.A., Lechler, P.J., Miller, J.R., Turner, J.N., 2006. A geomorphological approach to the mamagement of rivers contaminated by metal mining. Geomorphology 79, 423–447.
- Madej, M.A., 2001. Erosion and sediment delivery following removal of forest roads. Earth Surface Processes and Landforms 26, 175–190.
- Madej, M.A., Ozaki, V., 1996. Channel response to sediment wave propagation and movement, Redwood Creek, California, USA. Earth Surface Processes and Landforms 21, 911–927.
- Madej, M.A., Ozaki, V., 2009. Persistence of effects of high sediment loading in a salmon-bearing river, northern California. In: James, L.A., Rathburn, S.L., Whittecar, G.R. (Eds.), Management and Restoration of Fluvial Systems with Broad Historical Changes and Human Impacts: Geological Society of America Special Paper, 451, pp. 43–55.
- Magilligan, F.J., McDowell, P.F., 1997. Stream channel adjustments following elimination of cattle grazing. Journal of the American Water Resources Association 33, 867–878. Marlon, J., Bartein, P.J., Whitlock, C., 2006. Fire-fuel-climate linkages in the
- northwestern USA during the Holocene. The Holocene 16, 1059–1071.
- May, C.L., Pryor, B., Lisle, T.E., Lang, M., 2009. Coupling hydrodynamic modeling and empirical measures of bed mobility to predict the risk of scour and fill of salmon redds in a large regulated river. Water Resources Research 45, W05402.
- McAuliffe, J.R., Scuderi, L.A., McFadden, L.D., 2006. Tree-ring record of hillslope erosion and valley floor dynamics: landscape responses to climate variation during the last 400 yr in the Colorado Plateau, northeastern Arizona. Global and Planetary Change 50, 184–201.
- McCabe, G.J., Palecki, M.A., Betancourt, J.L., 2004. Pacific and Atlantic Ocean influences on multi-decadal drought frequency in the United States. Proceedings of the National Academy of Sciences, USA 101, 4136–4141.
- McFadden, L.D., McAuliffe, 1997. Lithologically influenced geomorphic responses to Holocene climatic changes in the Southern Plateau, Arizona: a soil-geomorphic and ecologic perspective. Geomorphology 19, 303–332.
- McKenzie, D., Gedalof, Z., Peterson, D.L., Mote, P., 2004. Climate change, wildfire, and conservation. Conservation Biology 18, 890–902.
- Megahan, W.F., 1974. Erosion over time on severely disturbed granitic soils: a model. USDA Forest Service, Intermountain Research Station, Research Paper INT-156. 14 pp.
- Megahan, W.F., 1986. Recent studies on erosion and its control on forest lands in the United States. 18th IUFRO (International Union of Forestry Research Organizations) World Congress Division 1, 178–189.
- Megahan, W.F., Kidd, W.J., 1972. Effects of logging roads on sediment production rates in the Idaho Batholith. USDA Forest Service, Intermountain Research Station, Research Paper INT-123. 14 pp.

- Megahan, W.F., Molitor, D.C., 1975. Erosional effects of wildfire and logging in Idaho. Symposium on Watershed Management. American Society of Civil Engineers, New York, pp. 423–444.
- Megahan, W.F., Day, N.F., Bliss, T.M., 1978. Landslide occurrence in the western and central northern Rocky Mountain physiographic province in Idaho. In: Youngberg, C.T. (Ed.), Forest Soils and Land Use, Proceedings of the Fifth North American Forest Soils Conference. Colorado State University, Department of Forest and Wood Sciences, Fort Collins, CO, pp. 116–139.
- Megahan, W.F., Platts, W., Kulesza, B., 1980. Riverbed improves over time: South Fork Salmon. Symposium on Watershed Management. American Society of Civil Engineers, New York, pp. 380–395.
- Megahan, W.F., Potyondy, J.P., Seyedbagheri, K.A., 1992. Best management practices and cumulative effects from sedimentation in the South Fork Salmon River: an Idaho case study. In: Naiman, R.J. (Ed.), Watershed Management. Springer-Verlag, New York, pp. 401–414.
- Megahan, W.F., King, J.G., Seyedbagheri, K.A., 1995. Hydrologic and erosional responses of a granitic watershed to helicopter logging and broadcast burning. Forest Science 41, 777–795.
- Megahan, W.F., Wilson, M., Monsen, S.B., 2001. Sediment production from granitic cutslopes on forest roads in Idaho, USA. Earth Surface Processes and Landforms 26, 153–163.
- Meyer, G.A., Pierce, J.L., 2003. Climatic controls on fire-induced sediment pulses in Yellowstone National Park and central Idaho: a long-term perspective. Forest Ecology and Management 178, 89–104.
- Meyer, G.A., Wells, S.G., 1997. Fire-related sedimentation events on alluvial fans, Yellowstone National Park, USA. Journal of Sedimentary Research 67, 766–791.
- Meyer, G.A., Wells, S.G., Jull, A.J.T., 1995. Fire and alluvial chronology in Yellowstone National Park: climatic and intrinsic controls on Holocene geomorphic processes. Geological Society of America Bulletin 107, 1211–1230.
- Meyer, G.A., Pierce, J.L., Wood, S.H., Jull, A.J.T., 2001. Fire, storms, and erosional events in the Idaho batholith. Hydrological Processes 15, 3025–3038.
- Miller, J.P., Leopold, L.B., 1961. Simple measurements of morphological changes in river channels and hillslopes. UNESCO Symposium on Changes of Climate Proceedings, pp. 421–427.
- Miller, C., Urban, D.L., 2000. Modeling the effects of forest management alternatives on Sierra Nevada mixed-conifer forests. Ecological Applications 10, 85–94.
- Miller, D., Luce, C., Benda, L., 2003. Time, space, and episodicity of physical disturbance in streams. Forest Ecology and Management 178, 121–140.
- Milly, P.C.D., Betancourt, J., Falkenmark, M., Hirsch, R.M., Kundzewicz, Z.W., Lettenmaier, D.P., Stouffer, R.J., 2008. Stationarity is dead: whither water management? Science 319, 573–574.
- Molnar, P., 2001. Climate change, flooding in arid environments, and erosion rates. Geology 29, 1071–1074.
- Montgomery, D.R., 1994. Road surface drainage, channel initiation, and slope instability. Water Resources Research 30, 1925–1932.
- Montgomery, D.R., 2003. King of Fish: The Thousand-Year Run of Salmon. Westview Press, Boulder, CO.
- Montgomery, D.R., Buffington, J.M., 1997. Channel-reach morphology in mountain drainage basins. Geological Society of America Bulletin 109, 596–611.
- Montgomery, D.R., Buffington, J.M., Peterson, N.P., Schuett-Hames, D., Quinn, T.P., 1996. Streambed scour, egg burial depths, and the influence of salmonid spawning on bed surface mobility and embryo survival. Canadian Journal of Fisheries and Aquatic Sciences 53, 1061–1070.
- Montgomery, D.R., Beamer, E.M., Pess, G.R., Quinn, T.P., 1999. Channel type and salmonid spawning distribution and abundance. Canadian Journal of Fisheries and Aquatic Sciences 56, 377–387.
- Montgomery, D.R., Schmidt, K.M., Greenberg, H.M., Dietrich, W.E., 2000. Forest clearing and regional landsliding. Geology 28, 311–314.
- Moody, J.A., Martin, D.A., 2009. Synthesis of sediment yields after wildland fire in different rainfall regimes in the western United States. International Journal of Wildland Fire 18, 96–115.
- Moody, J.A., Martin, D.A., Cannon, S.H., 2008. Post-wildfire erosion in two geologic terrains in the western USA. Geomorphology 92, 103–118.
- Morgan, P., Heyerdahl, E.K., Gibson, C.E., 2008. Multi-season climate synchronized forest fires throughout the 20th century, northern Rockies, USA. Ecology 89, 717–728.
- Mote, P.W., Hamlet, A.F., Clark, M.P., Lettenmaier, D.P., 2005. Declining mountain snowpack in western North America. Bulletin of the American Meteorological Society 86, 1–39.
- Motha, J.A., Wallbrink, P.J., Hairsine, P.B., Grayson, R.B., 2003. Determining the sources of suspended sediment in a forested catchment in south-eastern Australia. Water Resources Research 39, 1056.
- Nehlsen, W., Williams, J.E., Lichatowich, J.A., 1991. Pacific salmon at the crossroads: stocks at risk from California, Oregon, Idaho, and Washington. Fisheries 16, 4–21.
- Nelson, R.L., McHenry, M.L., Platts, W.S., 1991. Mining. In: Meehan, W.R. (Ed.), Influences of Forest and Rangeland Management on Salmonid Fishes and Their Habitats. American Fisheries Society Special Publication, 19. Bethesda, MD, pp. 425–457.
- Overpeck, J.T., Udall, B., 2010. Dry times ahead. Science 328, 1642-1643.
- Overpeck, J.T., Rind, D., Goldberg, R., 1990. Climate-induced changes in forest disturbance and vegetation. Nature 343, 51–53.
- Pagano, T., Garen, D., 2005. A recent increase in Western U.S. streamflow variability and persistence. Journal of Hydrometeorology 6, 173–179.
- Peterson, J.H., Kitchell, J.F., 2001. Climate regimes and water temperature changes in the Columbia River: bioenergetic implications for predators of juvenile salmon. Canadian Journal of Fisheries and Aquatic Sciences 58, 1831–1841.

- Pierce, I.L., Mever, G.A., 2008, Long-term history from alluvial fan sediments: the role of drought and climate variability, and implications for management of Rocky Mountain forests. International Journal of Wildland Fire 17, 84–95.
- Pierce, J.L., Meyer, G.A., Jull, A.J.T., 2004. Fire-induced erosion and millennial scale climate change in northern ponderosa pine forests. Nature 432, 87-90.
- Pierce, I.L., Mever, G.A., Rittenour, T., 2011, The relation of Holocene fluvial terraces to changes in climate and sediment supply, South Fork Payette River, Idaho. Quaternary Science Reviews 30, 628-645.
- Platts, W.S., 1981. Effects of livestock grazing. In: Meehan, W.R. (Ed.), Influence of Forest and Rangeland Management on Anadramous Fish Habitat in Western North America: USDA Forest Service, Pacific Northwest Research Station, General Technical Report PNW-GTR-124, pp. 389–423.
- Platts, W.S., 1991. Livestock grazing. In: Meehan, W.R. (Ed.), Influences of Forest and Rangeland Management on Salmnoid Fishes and Their Habitats, ; American Fisheries Society Special Publication, 19. Bethesda, MD, pp. 389–423. Poff, N.L., Allan, J.D., Bain, M.B., Karr, J.R., Prestegaard, K.L., Richter, B.D., Sparks, R.E.,
- Stromberg, J.C., 1997. The natural flow regime. BioScience 47, 769-784.
- Prasad, A. 2007. A tool to analyze environmental impacts of roads on forested watersheds. Unpub. M.S. Thesis. Utah State University, Logan, 211 pp.
- Rajagopalan, B., Nowak, K., Prairie, J., Hoerling, M., Harding, B., Barsugli, J., Ray, A., Udall, B., 2009. Water supply risk on the Colorado River: can management mitigate? Water Resources Research 45, W08201. doi:10.1029/2008WR007652.
- Reeves, G., Benda, L., Burnett, K., Bisson, P., Sedell, J., 1995. A disturbance-based ecosystem approach to maintaining and restoring freshwater habitats of evolutionary significant units of anadromous salmonids in the Pacific Northwest. In: Nielsen, J.L. (Ed.), Evolution and the Aquatic Ecosystem: Defining Unique Units in Population Conservation: American Fisheries Society Symposium, 17, pp. 334-349. Bethesda, MD.
- Reeves, G.H., Bisson, P.A., Rieman, B.E., Benda, L.E., 2006. Postfire logging in riparian areas. Conservation Biology 20, 994-1004.
- Regonda, S., Rajagopalan, B., Clark, M., Pitlick, J., 2005. Seasonal cycle shifts in hydroclimatology over the western United States. Journal of Climate 18, 372-384. doi:10.1175/ICLI-3272.1.
- Reid, L.M., Dunne, T., 1984. Sediment production from forest road surfaces. Water Resources Research 20, 1753-1761.
- Reid, L.M., Dunne, T., Cederholm, C.J., 1981. Application of sediment budget studies to the evaluation of logging road impact. New Zealand Journal of Hydrology 20, 49-62
- Resh, V.H., Brown, A.V., Covich, A.P., Gurtz, M.E., Li, H.W., Minshall, G.W., Reice, S.R., Sheldon, A.L., Wallace, J.B., Wissman, R.C., 1988. The role of disturbance in stream ecology. North American Benthological Society 7, 433-455.
- Rice, R.M., Corbett, E.S., Bailey, R.G., 1969. Soil slips related to vegetation, topography, and soil in southern California. Water Resources Research 5, 647-659.
- Rice, S.P., Greenwood, M.T., Joyce, C.B., 2001. Macroinvertebrate community changes at coarse sediment recruitment points along two gravel bed rivers. Water Resources Research 37, 2793-2803.
- Rieman, B.E., Lee, D.C., Chandler, G., Myers, D., 1997. Does wildfire threaten extinction for salmonids? Responses of redband trout and bull trout following recent large fires on the Boise National Forest. In: Greenlee, J. (Ed.), Proceedings of the Conference on Wildfire and Threatened and Endangered Species and Habitats. International Association of Wildland Fire, Fairfield, WA, pp. 47-57.
- Rieman, B.E., Hessburg, P.F., Luce, C., Dare, M.R., 2010. Wildfire and management of forests and native fishes: conflict or opportunity for convergent solutions? BioScience 60, 460-468.
- Robichaud, P.R., Beyers, J.L., Neary, D.G., 2000. Evaluating the effectiveness of postfire rehabilitation treatments. USDA Forest Service, Rocky Mountain Research Station, General Technical Report RMRS-GTR-63. 85 pp.
- Roering, J.J., Gerber, M., 2005. Fire and the evolution of steep, soil-mantled landscapes. Geology 33, 349-352.
- Rosenberger, A., Dunham, J., Rieman, B., 2005. Effects of Wildfire and Channel Disturbance on Individual and Life-history Traits of Rainbow Trout in Idaho Streams. American Fisheries Society Annual Meeting, Anchorage, AK. http:// 209.66.94.27/2005Abs/afssearchinfo_sched.cfm.
- Rosenberger, A.E., Dunham, J.B., Buffington, J.M., Wipfli, M.S., 2011. Persistent effects of wildfire and debris flows on the invertebrate prey base of rainbow trout in Idaho streams. Northwest Science 85, 55-63.
- Ryan, S.E., Dixon, M.K., 2008. Spatial and temporal variability in stream sediment loads using examples from the Gros Ventre Range, Wyoming, USA. In: Habersack, H., Piégay, H., Rinaldi, M. (Eds.), Gravel-Bed Rivers VI: From Process Understanding to River Restoration. Elsevier, Amsterdam, pp. 387-407.
- Salo, E.O., Cundy, T.W. (Eds.), 1987. Streamside Management: Forestry and Fishery Interactions. University of Washington, Institute of Forest Resources, Seattle, WA. 471 pp.
- Schmidt, K.M., Roering, J.J., Stock, J.D., Dietrich, W.E., Montgomery, D.R., Schaub, T., 2001. The variability of root cohesion as an influence on shallow landslide susceptibility in the Oregon Coast Range. Canadian Geotechnical Journal 38, 995-1024.
- Schumm, S.A., Hadley, R.F., 1957. Arroyos and the semiarid cycle of erosion. American Journal of Science 255, 164-174.
- Schumm, S.A., Parker, R.S., 1973. Implications for complex response of drainage systems for Quaternary alluvial stratigraphy. Nature 243, 99-100.
- Service, R.F., 2004. As the West goes dry. Science 303, 1124-1127.
- Seyedbagheri, K.A., McHenry, M.L., Platts, W.S., 1987. An annotated bibliography of the hydrology and fishery studies of the South Fork Salmon River. USDA Forest Service, Intermountain Research Station, General Technical Report INT-235. 27 pp.

- Shakesby, R.A., Doerr, S.H., 2006, Wildfire as a hydrological and geomorphological agent. Earth Science Reviews 74, 269-307.
- Shaub, S., 2001. Landslides and wildfire: An example from the Boise National Forest. unpub. M.S. thesis, Boise State University, Boise, ID, 85 pp.
- Sidle, R.C., 2005. Influence of forest harvesting activities on debris avalanches and flows. In: Jakob, M., Hungr, O. (Eds.), Debris Flow Hazards and Related Phenomena. Springer-Praxis, Heidelberg, pp. 345-367.
- Sidle, R.C., Pearce, A.J., O'Loughlin, C.L., 1986. Hillslope stability and land use. Water Resources Monograph, 11. American Geophysical Union, Washington, DC. 140 pp.
- Smith, J.D., 2004. The role of riparian shrubs in preventing floodplain unraveling along the Clark Fork of the Columbia River in the Deer Lodge Valley, Montana. In: Bennett, S.J., Simon, A. (Eds.), Riparian Vegetation and Fluvial Geomorphology. American Geophysical Union, Washington, DC, pp. 71–85.
- Stephens, S.L., Moghaddas, J.J., 2005. Fuel treatment effects on snags and coarse woody debris in a Sierra Nevada mixed conifer forest. Forest Ecology and Management 214 53-64
- Stewart, I.T., 2009. Changes in snowpack and snowmelt runoff for key mountain regions. Hydrological Processes 23, 78-94.
- Stewart, I.T., Cayan, D.R., Dettinger, M.D., 2004. Changes in snowmelt runoff timing in western North America under a "business as usual" climate change scenario. Climatic Change 62, 217-232.
- Sutherland, D.G., Hansler-Ball, M.E., Hilton, S.J., Lisle, T.E., 2002. Evolution of a landslideinduced sediment wave in the Navarro River, California. Geological Society of America Bulletin 114, 1036-1048.
- Suttle, K.B., Power, M.E., Levine, J.M., McNeely, C., 2004. How fine sediment in riverbeds impairs growth and survival of juvenile salmonids. Ecological Applications 14, 969-974.
- Swanson, F.J., 1981. Fire and geomorphic processes. In: Mooney, H.A., Bonnicksen, T.M., Christensen, N.L., Lotan, J.E., Reiners, W.A. (Eds.), Proceedings of the Conference on Fire Regimes and Ecosystem Properties. USDA Forest Service General Technical Report WO-26, pp. 401-420.
- Swanson, F.J., Benda, L.E., Duncan, S.H., Grant, G.E., Megahan, W.F., Reid, L.M., Ziemer, R.R., 1987. Mass failures and other processes of sediment production in Pacific Northwest forest landscapes. In: Salo, E.O., Cundy, T.W. (Eds.), Streamside Management: Forestry and Fishery Interactions. University of Washington, Institute of Forest Resources, Seattle, WA, pp. 9-38.
- Swanston, D.N., 1970. Mechanics of debris flow avalanching in shallow till soils of southeast Alaska. USDA Forest Service, Pacific Northwest Forest and Range Experiment Station Research Paper PNW-103, Portland, OR. 17 pp.
- Swanston, D.N., 1971. Principal soil movement processes influenced by road building, logging, and fire. Forest Land Uses and Stream Environment. Oregon State University, School of Forestry and Department of Fisheries and Wildlife, Corvallis, OR, pp. 29-40.
- Swanston, D.N., 1974. The forest ecosystem of southeast Alaska: 5. Soil mass movement, USDA Forest Service, Pacific Northwest Forest and Range Experiment Station General Technical Report PNW-17, Portland, OR. 22 pp.
- Swanston, D.N., 1976. Erosion processes and control methods in North America. 16th IUFRO (International Union of Forestry Research Organizations) World Congress, Division 1. Norwegian Forest Research Institute, Ås, Norway. pp. 251-275.
- Swetnam, T.W., Betancourt, J.L., 1998. Mesoscale disturbance and ecological response to decadal climate variability in the American Southwest. Journal of Climate 11, 3128-3147.
- Switalski, T.A., Bissonette, J.A., DeLuca, T.H., Madej, M.A., 2004. Benefits and impacts of road removal. Frontiers in Ecology and the Environment 2, 21-28.
- Tennant, C., Crosby, B.T., 2009. Distinct regimes: the hydrology and geomorphology of twelve tributaries to the Salmon River. Geological Society of America Abstracts with Programs 41 (7), 289.
- Tonina, D., Buffington, J.M., 2009. A three-dimensional model for analyzing the effects of salmon redds on hyporheic exchange and egg-pocket habitat. Canadian Journal of Fisheries and Aquatic Sciences 66, 2157-2173.
- Townsend, C.R., 1989. The patch dynamics concept of stream community ecology. Journal of the North American Benthological Society 8, 36-50.
- Trimble, S.W., Mendel, A.C., 1995. The cow as a geomorphic agent a critical review. Geomorphology 13, 233-255.
- Trouet, V., Taylor, A.H., Wahl, E.R., Skinner, C.N., Stephens, S.L., 2010. Fire-climate interactions in the American West since 1400 CE. Geophysical Research Letters 37, L04702.
- van Mantgem, P.J., Stephenson, N.L., Bryne, J.C., Daniels, L.D., Franklin, J.F., Fulé, P.Z., Harmon, M.E., Larson, A.J., Smith, J.M., Taylor, A.H., Veblen, T.T., 2009. Widespread increase of tree mortality rates in the western United States. Science 323, 521-524.
- Verhaar, P.M., Biron, P.M., Ferguson, R.I., Hoey, T.B., 2010. Implications of climate change in the 21st century on simulated magnitude and frequency of bed-material transport in tributaries of the Saint-Lawrence. Hydrological Processes, published online doi:. doi:10.1002/hyp. 7918.
- Webb, B.W., Hannah, D.M., Moore, R.D., Brown, L.E., Nobilis, F., 2008. Recent advances in stream and river temperature research. Hydrological Processes 22, 902–918.
- Welcker, C., 2011. Bulking debris flow initiation and impacts. unpub. doctoral dissertation, University of Idaho, Boise, ID, 179 pp.
- Wells II, W.G., 1987. The effect of fire on the generation of debris flows. In: Costa, J.E., Wieczorek, G.F. (Eds.), Debris Flows/Avalanches, Geological Society of America Reviews in Engineering Geology, 7, pp. 105-114.
- Wemple, B.C., Jones, J.A., 2003. Runoff production on forest roads in a steep, mountain catchment. Water Resources Research 39, 1220. doi:10.1029/2002WR001744.
- Wemple, B.C., Swanson, F.J., Jones, J.A., 2001. Forest roads and geomorphic process interactions, Cascade range, Oregon. Earth Surface Processes and Landforms 26, 191-204.

- Westerling, A.L., Brown, T.J., Gershunov, A., Cayan, D.R., Dettinger, M.D., 2003. Climate and wildfire in the western United States. Bulletin of the American Meteorological Society 84, 595–604.
- Westerling, A.L., Hidalgo, H.G., Cayan, D.R., Swetnam, T.W., 2006. Warming and earlier spring increase western U.S. forest wildfire activity. Science 313, 940–943.
- Whiting, P.J., Matisoff, G., Fornes, W., Soster, F.M., 2005. Suspended sediment sources and transport distances in the Yellowstone River basin. Geological Society of America Bulletin 117, 515–529.
- Whitlock, C., Bartlein, P.J., 1993. Spatial variations of Holocene climatic change in the Yellowstone region. Quaternary Research 39, 231–238.
- Whitlock, C., Bartlein, P.J., 1997. Vegetation and climate change in northwestern America during the past 125 kyr. Nature 388, 57–61.
- Whitlock, C., Shafer, S.L., Marlon, J., 2003. The role of climate and vegetation change in shaping past and future fire regimes in the northwestern US and the implications for ecosystem management. Forest Ecology and Management 178, 5–21.
- Whitlock, C., Marlon, J., Briles, C., Brunelle, A., Long, C., Bartlein, P., 2008. Long-term relations among fire, fuel, and climate in the north-western US based on lakesediment studies. International Journal of Wildland Fire 17, 72–83.
- Wilcock, P.R., 1992. Flow competence: a criticism of a classic concept. Earth Surface Processes and Landforms 17, 289–298.
- Wilcock, P.R., 1998. Two-fraction model of initial sediment motion in gravel-bed rivers. Science 280, 410–412.

- Wooster, J.K., Dusterhoff, S.R., Cui, Y., Sklar, L.S., Dietrich, W.E., Malko, M., 2008. Sediment supply and relative size distribution effects on fine sediment infiltration into immobile gravels. Water Resources Research 44, W03424.
- Wohl, E., 2006. Human impacts to mountain streams. Geomorphology 79, 217–248.
- Wohl, E., Cenderelli, D.A., 2000. Sediment deposition and transport patterns following a reservoir sediment release. Water Resources Research 36, 319–333.
- Zhang, P., Molnar, P., Downs, W.R., 2001. Increased sedimentation rates and grain sizes 2–4 myr ago due to the influence of climate change on erosion rates. Nature 410, 891–897.
- Ziegler, A.D., Giambelluca, T.W., 1997. Importance of rural roads as source areas for runoff in mountainous areas of northern Thailand. Journal of Hydrology 196, 204–229.
- Ziegler, A.D., Sutherland, R.A., Giambelluca, T.W., 2000. Runoff generation and sediment production on unpaved roads, footpaths, and agricultural land surfaces in northern Thailand. Earth Surface Processes and Landforms 25, 519–534.
- Ziegler, A.D., Giambelluca, T.W., Tran, L.T., Vana, T.T., Nullet, M.A., Fox, J., Duc Vien, T., Pinthong, J., Maxwell, J.F., Evett, S., 2004. Hydrological consequences of landscape fragmentation in mountainous northern Vietnam: evidence of accelerated overland flow generation. Journal of Hydrology 287, 124–146.
- Ziemer, R.R., 1981. The role of vegetation in the stability of forested slopes. 17th IUFRO (International Union of Forest Research Organizations) World Congress Division 1, 297–308.